



# Hobbs City Commission Regular Meeting City Hall, City Commission Chamber 200 E. Broadway, 1<sup>st</sup> Floor Annex, Hobbs, New Mexico

# Monday, January 5, 2015 - 6:00 p.m.

Sam D. Cobb, Mayor

Marshall R. Newman Commissioner - District 1 Jonathan Sena Commissioner - District 2

Crystal Mullins Commissioner - District 3

Joseph D. Calderón Commissioner - District 4 Garry A. Buie Commissioner - District 5 John W. Boyd Commissioner - District 6

# AGENDA

# CALL TO ORDER AND ROLL CALL

# INVOCATION AND PLEDGE OF ALLEGIANCE

# APPROVAL OF MINUTES

- 1. Minutes of the December 15, 2014, Regular Commission Meeting
- 2. Minutes of the December 12, 2014, Special Commission Meeting

# PROCLAMATIONS AND AWARDS OF MERIT

**PUBLIC COMMENTS** (For non-agenda items.)

**<u>CONSENT AGENDA</u>** (The consent agenda is approved by a single motion. Any member of the Commission may request an item to be transferred to the regular agenda from the consent agenda without discussion or vote.)

3. Resolution No. 6237 - Declaring All Meetings of City Commission, Board and Committees to be Public Meetings *(Mike Stone)* 

# DISCUSSION

**<u>ACTION ITEMS</u>** (Ordinances, Resolutions, Public Hearings)

- 4. <u>PUBLIC HEARING</u>: Resolution No. 6238 Regarding the Transfer of Location of Liquor License No. 4006 Owned by Allsup's Convenience Stores, Inc., and Located at 2810 Lovington Highway, Hobbs, New Mexico (*Mike Stone*)
- 5. Resolution No. 6239 Approving Financial Participation with the Lea County Community Improvement Corporation (LCCIC) in an Updated Local Census Report and Growth Forecast Through 2020 Produced by University of New Mexico's Bureau of Business and Economic Research (BBER) (Todd Randall)
- 6. Resolution No. 6240 Approval of a Development Agreement with Sombra Homes, LLC, Concerning the Development of Market Rate Single Family Housing Located within Multiple Subdivisions *(Kevin Robinson)*
- 7. Resolution No. 6241 Approving an Affordable Housing Funding Commitment and Letter of Financial Support to Tierra Realty Trust for a Proposed Affordable Housing Complex to be Located Southwest of the Intersection of Yeso and Jefferson, Phase 2 of Playa Escondida *(Kevin Robinson)*
- 8. Resolution No. 6242 Approving a Memorandum of Understanding with Xcel Energy (Southwestern Public Service Company) Extending the Current Franchise Agreement until September 30, 2016 *(Mike Stone)*
- 9. Consideration of Approval of a Reclassification of Funds to Fund the Installation of Additional Snythetic Turf in the Outfields on Paul White, Nichol Shepard, McNeil and Campbell Ball Fields at Complex I (Doug McDaniel)

# COMMENTS BY CITY COMMISSIONERS, CITY MANAGER

- 10. Next Meeting Dates:
  - ▶ Work Session Tuesday, January 20, 2015, at 5:00 p.m.
  - Regular Meeting Tuesday, January 20, 2015, at 6:00 p.m.

**ADJOURNMENT** 

If you are an individual with a disability who is in need of a reader, amplifier, qualified sign language interpreter, or any other form of auxiliary aid or service to attend or participate in the above meeting, please contact the City Clerk's Office at (575) 397-9207 at least 72 hours prior to the meeting or as soon as possible.

	CITY OF H	OBBS					
1.LL	COMMISSION STAFF SUI	AFF SUMMARY FORM					
TTOOOS, NEW MEXICO	MEETING DATE: <u>Janu</u>	<u>ary 5, 2015</u>					
SUBJECT:	Commission Meeting Minutes						
DEPT. OF ORIGIN: DATE SUBMITTED: SUBMITTED BY:	City Clerk's Office December 26, 2014 Jan Fletcher, City Clerk						
Summary:		· · · · · · · · · · · · · · · · · · ·					
The following minutes a	re submitted for approval:						
	ing of December 15, 2014 ng of December 12, 2014						
Fiscal Impact:	F	Reviewed By:					
N/A		Finance Department					
Attachments:	- <u>, , </u>						
Minutes as referenced u	nder "Summary".						
Legal Review:	Approved A	s To Form:					
		City Attorney					
Recommendation:							
Motion to approve the m	inutes as presented.						
Approved For Submit	2 II	CITY CLERK'S USE ONLY COMMISSION ACTION TAKEN					
Department Direc	tor Resolution No Ordinance No	Continued To:					
April 4	Approved	Denied					
Acting City Manag	ger Other	File No.					

Minutes of the regular meeting of the Hobbs City Commission held on Monday, December 15, 2014, in the City Commission Chamber, 200 East Broadway, 1<sup>st</sup> Floor Annex, Hobbs, New Mexico.

#### Call to Order and Roll Call

Mayor Cobb called the meeting to order at 6:00 p.m. and welcomed everyone in attendance to the meeting. The City Clerk called the roll and the following answered present:

	Mayor Sam D. Cobb Commissioner Marshall R. Newman Commissioner Jonathan Sena Commissioner Crystal Mullins Commissioner Joseph D. Calderón Commissioner Garry A. Buie Commissioner John W. Boyd
Also present:	J. J. Murphy, City Manager Mike Stone, City Attorney Toby Spears, Finance Director Chris McCall, Police Chief Tim Kent, Fire Chief Barry Young, Deputy Fire Chief Shawn Williams, Fire Captain Paul Thompson, Fire Captain Ron Roberts, Information Technology Director Todd Randall, City Engineer Tim Woomer, Utilities Director Doug McDaniel, Parks and Recreation Director Linda Howell, Golf Course General Manager Matt Hughes, Golf Superintendent Lindsay Chism, Director of Communications Nikki Sweet, Human Resources Director Sandy Farrell, Library Director Kevin Robinson, Development Coordinator Jacque Pennington, Public Transportation Supervisor Ann Betzen, Executive Assistant/Risk Manager Mollie Maldonado, Deputy City Clerk Jan Fletcher, City Clerk 19 citizens

## Invocation and Pledge of Allegiance

Commissioner Sena delivered the invocation and Commissioner Newman led the Pledge of Allegiance.

## Approval of Minutes

Commissioner Newman moved that the minutes of the regular meeting held on December 1, 2014, be approved as presented. Commissioner Boyd seconded the motion and the vote was recorded as follows: Newman yes, Sena yes, Mullins yes, Calderón yes, Buie yes, Boyd yes, Cobb yes. The motion carried.

## Proclamations and Awards of Merit

There were no proclamations or awards of merit presented.

#### **Public Comments**

There were no public comments.

#### Consent Agenda

Mayor Cobb explained the Consent Agenda and the process for removing an item from the Consent Agenda and placing it under Action Items.

Commissioner Sena moved for approval of the following Consent Agenda Item(s):

<u>Resolution No. 6230 - Authorizing a Professional Services Agreement with Luke</u> <u>Otero for Lobbying Services in the Amount of \$24,500 for FY 14-15</u>.

Resolution No. 6231 - Determining that Certain Structures are Ruined, Damaged and Dilapidated Requiring Removing from the Municipality (1310 East Park and 609 ½ East Dunnam).

Resolution No. 6232 - Authorizing Approval of a Cooperative Project Agreement with NMDOT in the Amount of \$185,000.00 for Transportation Alternative Small Urban (TAPS) Funds for Construction of Sidewalk and ADA Ramps on Main Street from Dal Paso to 9<sup>th</sup> Street.

<u>Resolution No. 6233 - Authorizing Approval of a Grant Application with the New</u> <u>Mexico Department of Health for EMS Fund Act Local Funding Program for FY 2016</u>.

Commissioner Boyd seconded the motion and the vote was recorded as follows: Newman yes, Sena yes, Mullins yes, Calderón yes, Buie yes, Boyd yes, Cobb yes. The motion carried. Copies of the resolution and supporting documentation are attached and made a part of these minutes.

## **Discussion**

<u>Mission Statement for the City of Hobbs</u>. Mr. J. J. Murphy, City Manager, presented a PowerPoint presentation to the Commission regarding the new City of Hobbs Mission Statement. He stated the mission of the City is to provide "Service" and an acronym for S.E.R.V.I.C.E. is as follows:

- S Safety
- E Engaged Team Member
- **R** Responsibility
- V Visionary
- I Inclusive
- C Custom
- E Enhance Quality of Life

Mr. Murphy stated a Committee was formed of City staff who developed the mission statement with no additional cost to the taxpayers.

Mayor Cobb stated City employees currently fulfill the City's new Mission Statement. Commissioner Newman agreed with Mayor Cobb.

<u>Warrior Award</u>. Mr. Murphy stated the Warrior Award is a recognition program recently developed to acknowledge those employees who go above and beyond in their work at the City. He presented the helmet for the Warrior Award to Ms. Jacque Pennington, Public Transportation Supervisor. Mr. Murphy stated Ms. Pennington's compassion and understanding of her employees and the occasional problems they face are specific reasons she is a great leader. He stated Ms. Pennington observed one of her employees crying in the parking lot because she did not have the money to pay the co-payment for a necessary surgical procedure. Mr. Murphy stated Ms. Pennington told her employee not to worry and personally paid the co-payments, lodging expenses, food and gas on behalf of the employee. Mr. Murphy stated there will be a designated wall in City Hall to hang the pictures of the employees who have received the Warrior Award.

Ms. Jan Fletcher, City Clerk and Public Transportation Director, expressed appreciation to Ms. Pennington for all she does for the City and her staff.

# Action Items

<u>FINAL ADOPTION: Ordinance No. 1081 - Approving a Real Estate Lease and</u> <u>Option to Purchase Agreement for Real Property at 3425 North Northwest</u>. Mr. Mike Stone, City Attorney, explained the ordinance and stated the City owns real property located at 3425 North Northwest, Hobbs, New Mexico, and desires to lease the property to Ms. Linda Howell, Golf Course General Manager. He stated Ms. Howell is responsible for all utilities, upkeep on the property, renter's insurance and any necessary repairs less than \$500.00. The lease amount is \$1,500.00 monthly.

Proper publication having been made, and there being no public comments or discussion, Commissioner Boyd moved that Ordinance No. 1081 be adopted as presented. Commissioner Calderón seconded the motion and the vote was recorded as follows: Newman yes, Sena yes, Calderón yes, Mullins yes, Buie yes, Boyd yes, Cobb yes. The motion carried. A copy of the ordinance is attached and made a part of these minutes.

<u>Resolution No. 6234 - Consideration of Approval of RFP No. 474-15 and Resolution</u> <u>Approving an Affordable Housing Funding Commitment and Letter of Financial</u> <u>Support to Chelsea Investment Corporation for Proposed Affordable Housing</u> <u>Complex Upon Municipal Property Located Within Block 47 of the Original Hobbs</u> <u>Addition in Downtown Hobbs</u>. Mr. Kevin Robinson, Development Coordinator, explained the resolution and stated the published RFP No. 474-15 is seeking proposals from Low Income Housing Tax Credit Developers to provide no less than 60 low to moderate income rent-restricted housing units upon municipally owned property located near the new Boys and Girls Club that is currently under construction. He stated four proposals were received and staff recommends awarding the proposal to Chelsea Investment Corporation.

Mr. Murphy stated the New Mexico Mortgage Finance Authority will conduct its own analysis to determine if Hobbs is in need of affordable housing. He stated if affordable housing is not warranted per the MFA's analysis, then funds will not be awarded to Chelsea Investment Corporation for the proposed development.

Commissioner Sena stated Chelsea Investment Corporation renovated the old Casa Hermosa, now known as Park Place, and did an outstanding job along with having excellent management in place. He stated Park Place is one of the best apartment complexes in the community.

Commissioner Sena moved that Resolution No. 6234 be adopted as presented. Commissioner Mullins seconded the motion and the vote was recorded as follows: Newman yes, Sena yes, Mullins yes, Calderón yes, Buie yes, Boyd yes, Cobb yes. The motion carried. Copies of the resolution and supporting documentation are attached and made a part of these minutes.

Ms. Robin Pelton with Chelsea Investment Corporation stated she manages Park Place and has been assigned to the downtown project. She stated MFA awarded the Housing Preservation Award to the Park Place development. She reviewed the percentage of Average Median Income (AMI) that the downtown project will be offering. Ms. Pelton stated there will be 15 vouchers for residents who are at a 30% AMI. She stated the development contains 64 units and will serve families if it is awarded the tax credits.

Resolution No. 6235 - Approving an Affordable Housing Funding Commitment and Letter of Financial Support to Yes Housing for a Proposed Affordable Housing Complex Upon Property Located Southeast of the Intersection of North Marland and Sanger. Mr. Robinson explained the resolution and stated Yes Housing has proposed to finance and develop a 96 unit affordable multi-family housing complex. He stated the project's total development cost is \$17,805,618.00 and a local contribution of 10% would earn the developer ten points in scoring toward LIHTC funding. Mr. Robinson stated a resolution is in place that authorizes the City to extend financial incentives to stimulate the development and construction of affordable housing projects for multi-family housing. In order to qualify, the project must be considered as an Affordable Housing Project according to the City's Affordable Housing Plan. He added that the project must also be approved and funded by NMMFA and comply with MFA rules. Mr. Robinson stated the resolution proposes that the City make a conditional offer of financial assistance in an amount to be determined by the Commission and a waiver development fees to Yes Housing if the proposed project is funded by the State of developed.

Commissioner Mullins stated she is excited that Yes Housing will be building an apartment complex in District 3 which is much needed. She expressed appreciation to Yes Housing for investing in Hobbs.

Commissioner Mullins moved that Resolution No. 6235 be adopted in the amount of \$2,185,000.00 as presented.

In reply to Commissioner Newman's question, Mayor Cobb stated Lea County Housing was organized in 2004 and members include himself, Ms. Wanda Bell, Reverend B. J. Choice and Mr. Russ Doss. He stated it is a privilege to be on the Lea County Housing Board and to witness the partnership it has with Affordable Housing Developers.

Mayor Cobb recognized Ms. Michelle DenBleyker with Yes Housing in the audience.

Ms. DenBleyker stated the project, to be located southeast of the intersection of North Marland and Sanger, will begin construction at the first of the year and will consist of 96 housing units.

In answer to Mayor Cobb's inquiry, Ms. DenBleyker stated 20 units will be rented at 80% AMI which is a little over \$1,200.00 for a three bedroom apartment. She continued that at 50% AMI for three bedrooms would rent at \$600.00 and at 30% AMI for a three bedroom would rent for \$347.00 monthly.

Mayor Cobb stated it is important to note that monthly rates on unit rentals will be based on income and cannot be raised for any other reason. Ms. DenBleyker agreed.

Commissioner Calderón seconded the motion and the vote was recorded as follows: Newman yes, Sena yes, Mullins yes, Calderón yes, Buie yes, Boyd yes, Cobb yes. The motion carried. Copies of the resolution and supporting documentation are attached and made a part of these minutes.

Consideration of Approval of RFP No. 473-15 and Recommendation to Accept Proposal from J & H Services, Inc., for the 2014 Trunk Line F Replacement Project in the Total Cost of \$1,323,163.80. Mr. Tim Woomer, Utilities Director, stated the 2014 Trunk Line F Replacement base project includes the complete removal and replacement of the existing 30" reinforced concrete pipe (RCP) along the railroad corridor from Humble Park to Berry St. and from Alto Street to Grimes Street. He stated the additives are as follows: Alternate #1 is to replace a portion of 21" RCP on Truck Line F at the intersection of Joe Harvey Blvd., and Lovington Hwy. Alternate #2 is for the contractor to perform by-pass pumping operations for the base project. Alternate #3 is for the contractor to perform by-pass pumping operations for Alternate #1 at Joe Harvey Blvd. and Lovington Hwy.

Mr. Woomer stated three responses were received and J & H Services Inc., was deemed the best responsive bid and is a good contractor.

There being no further comments, Commissioner Boyd moved to accept the proposal for 2014 Trunk Line F Replacement Project to J & H Services Inc., in the amount \$1,323,163.80 (including GRT) which includes Alternates 1, 2 and 3.

In response to Commissioner Newman's inquiry, Mr. Woomer stated the estimated cost to replace all of the deteriorating pipe is in the amount of \$12 million. He stated it would benefit the City to budget funds systematically to keep up with deteriorating pipes. Mr. Woomer stated there is \$5.5 million currently budgeted for FY 15 to replace deteriorating pipes.

In reply to Mayor Cobb's question, Mr. Woomer stated lateral pipes require road repair while Trunk Line F repairs do not.

In response to Commissioner Newman's inquiry, Mr. Woomer stated the current pump situation will be cleared up and removed.

There being no further discussion, Commissioner Buie seconded the motion and the vote was recorded as follows: Newman yes, Sena yes, Mullins yes, Calderón yes, Buie yes, Boyd yes, Cobb yes. The motion carried. Copies of the supporting documentation are attached and made a part of these minutes.

Resolution No. 6236 - Approval of a Development Agreement with Sombra Homes, LLC, Concerning the Development of Market Rate Single Family Housing Located within Multiple Subdivisions. Mr. Robinson stated Mr. Daniel Torres with Sombra Homes, LLC, is not present at tonight's meeting due to a medical issue.

Commissioner Newman stated he would prefer that a representative be present at the meeting to answer questions such as how many units will be developed and rental rates. Therefore, Commissioner Newman moved that Resolution No. 6236 be tabled until a representative from Sombra Homes LLC, can be present at the meeting to answer questions. Commissioner Boyd seconded the motion and the vote was recorded as follows: Newman yes, Sena yes, Mullins yes, Calderón yes, Buie yes, Boyd yes, Cobb yes. The motion carried.

In response to Commissioner Sena's inquiry, Mayor Cobb stated the development agreement with Sombra Homes, LLC, will be on the next agenda if a representative can be present at the meeting.

Consideration of Approval of RFP No. 468-15 for Professional Marketing Services for Rockwind Community Links and Recommendation to Accept Proposal from On Course Strategies. Mr. Doug McDaniel, Parks and Recreation Director, explained the proposal and stated four proposals for professional marketing services for the Rockwind Community Links were received and the Evaluation Committee determined three to be responsive. He stated the Committee selected Course Strategies who received the highest average score. Mr. McDaniel stated Course Strategies has submitted a comprehensive marketing and public relations action plan to the City for the marketing of the Rockwind Community Links Golf Course. He stated the key elements of the this plan include the following: generating national awareness and publicity for the course, capturing significant media exposure to key audiences, positioning the facility as being on par with the country's most highly regarded public/municipal courses and planning all of the grand opening events including the identification and recruitment of golf celebrities to appear at the grand opening. Mr. McDaniel stated Course Strategies has reduced the proposal cost for these services and the revised cost is \$10,000.00 per month which is \$120,000.00 annually. He stated various expenses including travel will have to be approved by

the City and Ms. Linda Howell, General Manager/PGA Golf Professional. Mr. McDaniel stated professional marketing services fees will be paid with Lodgers' Tax funds that have been budgeted for FY15.

Ms. Howell stated proper marketing will give Rockwind Community Links the opportunity to be on the map nationally.

In reply to Commissioner Newman's question, Ms. Howell stated that most of the old Ocotillo Golf Course signs on Lovington Hwy., have been replaced with new Rockwind Community Links signs. Mr. Todd Randall, City Engineer, agreed.

In response to Commissioner Mullins' inquiry, Ms. Howell stated the cost of the marketing services for Rockwind Community Links will be paid with Lodgers' Tax funds and the cost for the second year would be much less.

In answer to Mayor Cobb's question, Ms. Howell stated the second year of marketing services for Rockwind Community Links will need the Commission's approval.

Commissioner Calderón moved to accept the proposal from Course Strategies in the amount of \$120,000.00 for the marketing services for Rockwind Community Links as presented. Commissioner Sena seconded the motion and the vote was recorded as follows: Newman yes, Sena yes, Mullins yes, Calderón yes, Buie yes, Boyd yes, Cobb yes. The motion carried.

## Comments by City Commissioners, City Manager

Mr. Murphy stated he will not be present at the January 5, 2015, Commission Meeting because he will be on Military Leave. He wished everyone a Merry Christmas and a Happy New Year.

Commissioners Boyd, Sena, Mullins and Calderón also wished everyone a Merry Christmas.

Commissioner Buie expressed appreciation to the Water Office staff for responding and handling a problem in a timely manner for a City resident. He also wished everyone a Merry Christmas.

Commissioner Newman wished Mayor Cobb a Happy Early Birthday and wished everyone a Merry Christmas.

Commissioner Newman recognized the students in the audience from Hobbs High School (HHS), and stated the group is here representing the HHS AP Government Class for extra credit.

# <u>Adjournment</u>

There being no further discussion or business, Commissioner Mullins moved that the meeting adjourn. Commissioner Newman seconded the motion. The vote was recorded as follows: Newman yes, Sena yes, Mullins yes, Buie yes, Boyd yes, Calderón yes, Cobb yes. The motion carried. The meeting adjourned at 6:50 p.m.

SAM D. COBB, Mayor

ATTEST:

JAN FLETCHER, City Clerk

Minutes of the special meeting of the Hobbs City Commission held on Friday, December 12, 2014, in the City Commission Chambers, 200 East Broadway, Hobbs, New Mexico.

#### Call to Order and Roll Call

Mayor Cobb called the meeting to order at 10:00 a.m. The City Clerk called the roll and the following answered present:

	Mayor Sam D. Cobb Commissioner Marshall R. Newman Commissioner Jonathan Sena (via telephone) Commissioner Crystal Mullins (arrived 10:10 a.m.) Commissioner Joseph D. Calderón Commissioner Garry A. Buie Commissioner John W. Boyd
Also present:	Todd Randall, Acting City Manager Tim Kent, Fire Chief Eric Enriquez, Director of Community Services Freddie Salgado, Community Engagement Representative Doug McDaniel, Parks and Recreation Director Ann Betzen, Executive Assistant/Risk Manager Mollie Maldonado, Deputy City Clerk Jan Fletcher, City Clerk 5 citizens

## Invocation and Pledge of Allegiance

Commissioner Boyd delivered the invocation and Commissioner Buie led the Pledge of Allegiance.

## Public Comments

There were no public comments

#### Action Item

Resolution No. 6229 - Approval of the Canvass of the Special Municipal Election Held December 9, 2014, in the City of Hobbs, New Mexico, Regarding a Proposed Charter Amendment to Require Voter Photo Identification for All Municipal Elections. Ms. Jan Fletcher, City Clerk, presented the canvass of election returns of the special municipal election held on December 9, 2014. She stated there were a total of 1,310 votes cast in the election, which is a voter turnout percentage of 7.95%. Ms. Fletcher stated 906 votes were cast by voters at the two consolidated voting centers on election day and 68 ballots were issued in the Absentee Precinct with 1 ballot not returned of which a total of 67 votes were recorded by an M100 electronic vote tabulator for the Absentee Precinct as shown by the printed tabulator results. She further stated that 337 votes were cast in the Early Precinct. Ms. Fletcher summarized the final votes as follows:

## TOTAL VOTES CAST IN ALL PRECINCTS 1,310

#### **CONSOLIDATED VOTING CONVENIENCE CENTERS**

#### Teen Center, 620 West Alto

VOTES CAST 585

Amending the Hobbs City Charter to provide for required voter photo identification for all municipal elections.

For **458** 

Against **127** 

#### City Hall Annex, 200 East Broadway

VOTES CAST 321

Amending the Hobbs City Charter to provide for required voter photo identification for all municipal elections.

For **243** 

Against 78

## ABSENTEE PRECINCT

City Hall, 200 East Broadway

VOTES CAST 67

Amending the Hobbs City Charter to provide for required voter photo identification for all municipal elections.

For **61** 

Against 6

## EARLY PRECINCT

## City Hall, 200 East Broadway

VOTES CAST 337

Amending the Hobbs City Charter to provide for required voter photo identification for all municipal elections.

For **256** 

Against 81

## CANVASS SUMMARY

# TOTAL VOTES CAST IN ALL PRECINCTS 1,310

Amending the Hobbs City Charter to provide for required voter photo identification for all municipal elections.

For **1,018** 

Against 292

There being no discussion, Commissioner Boyd moved that Resolution No. 6229 be adopted as presented. Commissioner Buie seconded the motion and the vote was recorded as follows: Newman yes, Sena yes, Calderón yes, Buie yes, Boyd yes, Cobb yes. The motion carried. Copies of the resolution and supporting documentation are attached and made a part of these minutes.

Commissioner Mullins arrived at the meeting at 10:10 a.m.

Ms. Fletcher stated the equipment to produce voter photo identification for Hobbs registered voters is not in place at this time. She stated the Clerk's Office staff is maintaining a log of the names of any voter requesting a voter identification card. Ms. Fletcher stated the voter photo identification requirement will not be applicable until the next regular municipal election that is scheduled in March, 2016.

Mayor Cobb requested that Ms. Lindsay Chism, Director of Communications, prepare a media release to inform the community on the new voter photo identification requirements.

## Comments by City Commissioners, City Manager

There were no comments from the Commission.

## **Adjournment**

There being no further discussion or comments, Commissioner Calderón moved that the meeting adjourn. Commissioner Buie seconded the motion and the vote was recorded as follows: Sena yes, Mullins yes, Buie yes, Calderón yes, Boyd yes, Newman yes, Cobb yes. The motion carried. The meeting adjourned at 10:11 a.m.

SAM D. COBB, Mayor

ATTEST:

JAN FLETCHER, City Clerk



	CITY OF HOBBS
TTODDS.	MEETING DATE: January 5, 2015
SUBJECT: A Resolution Declaring All M Meetings	Meetings of City Commission, Boards and Committees to be Public
DEPT. OF ORIGIN: City Attorney's Off DATE SUBMITTED: December 30, 201 SUBMITTED BY: Michael H. Stone	
Summary: §10-15-1(D), NMSA 1978, provides that what notice for public meeting is reasona governing body setting forth the notice p	the public body shall determine at least annually in a public meeting able. This is a standard resolution adopted each year by the rocedures.
Fiscal Impact: None	Reviewed By:
Attachments: Resolution	
Legal Review:	$\sim$
	Approved As To Form:City Attorney
Recommendation: Adopt Resolution.	
Approved For Submittal By:	CITY CLERK'S USE ONLY COMMISSION ACTION TAKEN
Department Director	Resolution No.       Continued To:         Ordinance No.       Referred To:         Approved       Denied

.

#### CITY OF HOBBS

#### RESOLUTION NO. 6237

#### A RESOLUTION DECLARING ALL MEETINGS OF CITY COMMISSION AND BOARDS TO BE PUBLIC MEETINGS

WHEREAS, in accordance with Section 10-15-1, et seq., NMSA 1978 Comp., it is required that all meetings of a quorum of members of any board, commission or policy making body of any municipality, held for the purpose of formulating public policy, discussing any public business, or taking any action that may affect the public is a public meeting and must be open to the public at all times; and

WHEREAS, said statute also provides that no resolution, rule, regulation, ordinance or action of any board, committee or policy making body is valid unless done at a public meeting; and

WHEREAS, a meeting is not a public meeting unless due notice of the scheduled meeting is given to the public a reasonable time in advance of such scheduled meeting.

NOW, THEREFORE, BE IT RESOLVED BY THE GOVERNING BODY OF THE CITY OF HOBBS, NEW MEXICO, THAT:

1. Unless otherwise specified by the City Commission, all regular meetings shall be held semi-monthly on the first and third Mondays at 6:00 p.m. in the City of Hobbs Commission Chambers, City Hall Annex, 200 E. Broadway, Hobbs, New Mexico.

2. A proper manner of notifying the public of the subject matter of any public meeting is by posting a notice of such public meeting seventy-two (72) hours in advance.

All such notices shall be posted in writing on the bulletin board maintained for that purpose in the Hobbs City Hall.

Notice shall include broadcast stations licensed by the federal communications commission and newspapers of general circulation that have provided a written request for such notice.

3. As provided by state statute, the City Commission and any board or committee may recess and reconvene a meeting to a day subsequent to that stated in the meeting notice if, prior to recessing, the public body specifies the date, time and place for continuation of the meeting, and, immediately following the recessed meeting, posts notice of the date, time and place for the reconvened meeting on or near the door of the place where the original meeting was held and in at least one other location appropriate to provide public notice of the continuation of the meeting, which shall, for these purposes, be the bulletin board maintained for that purpose in the Hobbs City Hall. Only matters appearing on the agenda of the original meeting may be discussed at the reconvened meeting.

4. All notices shall set forth the time and place of the meeting and shall include an agenda listing the specific items of business to be discussed or transacted at the meeting. Except in the case of an emergency, the agenda shall be available to the public at least twenty-four (24) hours prior to the meeting.

5. Notwithstanding any provision, the Mayor and any two Commissioners or any three Commissioners may call, with whatever notice is possible under the circumstances, a meeting of any board, committee or City Commission, to consider any matter that needs emergency treatment because of a clear and present danger to the health, welfare or safety of the citizens of the City of Hobbs, New Mexico.

2

6. As provided by state statute, any member of the public body may participate in a meeting of the public body by means of a conference telephone or other similar communications equipment when it is otherwise difficult or impossible for the member to attend the meeting in person, provided that each member participating by conference telephone can be identified when speaking, all participants are able to hear each other at the same time and members of the public attending the meeting are able to hear any member of the public body who speaks during the meeting.

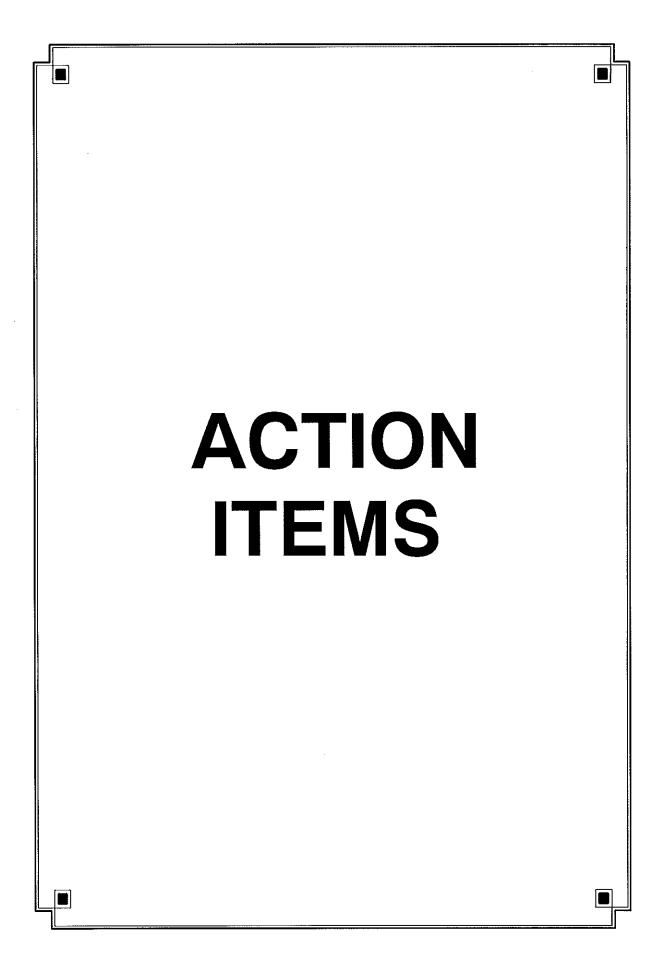
7. Any aggrieved person shall have the right to demand a public hearing without the issue having been prior thereto placed on the agenda or notice given the public as herein required for scheduled meetings by boards, committees or the City Commission.

PASSED, ADOPTED AND APPROVED this 5th day of January, 2015

SAM D. COBB, Mayor

ATTEST:

JAN FLETCHER, City Clerk



	CITY OF HOBBS						
Hable	MMISSION STAFF SUMMARY FORM						
	ETING DATE: January 5, 2015						
SUBJECT: Transfer of Location	of Liquor License No. 4006						
DEPT. OF ORIGIN: City Clerk's Of DATE SUBMITTED: December 29, SUBMITTED BY: Jan Fletcher, C	2014						
Summary:							
Application for transfer of location of	Liquor License No. 4006 is submitted as follows:						
Owner of Existing License: Current Premises Address:	Allsup's Convenience Stores, Inc. 2810 Lovington Highway						
Applicant D/B/A Name: Proposed Physical Address:	Allsup's Store No. 36 2810 Lovington Highway Hobbs, NM						
This application results from significant remodeling and setback of the building within the existing location at 2810 Lovington Highway. This application was received by the City Clerk's Office on December 4, 2014, and a public hearing must be held by the City within forty-five (45) days from receipt of such notice. The City has duly published notice of the hearing in the <i>Hobbs News Sun</i> and properly notified the applicant of such hearing by certified mail.							
Fiscal Impact:	Reviewed By:						
The applicant has paid the required	\$250.00 administrative fee to the City.						
Attachments:							
1. Application packet from the State of New Mexico, Alcohol and Gaming Division							
Legal Review:	Approved As To Form:City Attorney						
Recommendation:							
Motion to approve or disapprove the transfer of location of the liquor license.							
Approved For Submittal By:	CITY CLERK'S USE ONLY COMMISSION ACTION TAKEN						
Department Director	Resolution No.       Continued To:         Ordinance No.       Referred To:         Approved       Denied         Other       File No.						
Acting City Manager Other File No							

## **CITY OF HOBBS**

# RESOLUTION NO. 6238

#### A RESOLUTION REGARDING THE TRANSFER OF LOCATION OF LIQUOR LICENSE NO. 4006 OWNED BY ALLSUP'S CONVENIENCE STORES, INC., AND LOCATED AT 2810 LOVINGTON HIGHWAY HOBBS, NEW MEXICO

WHEREAS, the City of Hobbs has received the following application for transfer of location of Liquor License No. 4006:

Record Owner of Existing License: Current Premises Address:	Allsup's Convenience Stores, Inc. 2810 Lovington Highway Hobbs, NM 88240
Applicant D/B/A Name: Physical Address:	Allsup's Store No. 36 2810 Lovington Highway Hobbs, NM 88240

WHEREAS, the State of New Mexico, Alcohol and Gaming Division, has granted preliminary approval to the application for transfer of location of the liquor license and a public hearing is being held by the governing body of the City of Hobbs on January 5, 2015, on the question of whether or not the proposed transfer of location of the license should be granted. This application results from significant remodeling and setback of the building within the existing location at 2810 Lovington Highway.

NOW, THEREFORE, BE IT RESOLVED BY THE GOVERNING BODY OF THE CITY OF HOBBS, NEW MEXICO, that the transfer of location of Liquor License No. 4006 as referenced above be and is hereby \_\_\_\_\_\_\_\_\_\_(approved or disapproved).

PASSED, ADOPTED AND APPROVED this <u>5<sup>th</sup></u> day of <u>January</u>, 2015.

ATTEST:

SAM D. COBB, Mayor

JAN FLETCHER, City Clerk

## NOTICE OF PUBLIC HEARING REGARDING LIQUOR LICENSE CITY OF HOBBS, NEW MEXICO

NOTICE is hereby given that the City Commission of the City of Hobbs, New Mexico, will hold a public hearing at 6:00 p.m., on January 5, 2015, in the City Commission Chamber at City Hall, First Floor Annex, 200 East Broadway, Hobbs, New Mexico. The purpose of the hearing will be to determine whether the State of New Mexico Regulation and Licensing Department, Alcohol and Gaming Division, should approve or disapprove the following application:

## APPLICATION FOR TRANSFER OF LOCATION OF LIQUOR LICENSE NO. 4006

Record Owner of Existing License: Current D/B/A Name: Current Premises Address: Allsup's Convenience Stores, Inc. Allsup's Store No. 36 2810 Lovington Highway Hobbs, NM 88240

Applicant D/B/A Name: Proposed Physical Address: Allsup's Store No. 36 2810 Lovington Highway Hobbs, NM 88240

This application results from the significant remodeling and change of building premises within the site location at 2810 Lovington Highway, Hobbs, New Mexico.

DATED this 8<sup>th</sup> day of December, 2014.

E the

SAM D. COBB, Mayor



Susana Martinez GOVERNOR

Robert "Mike" Unthank SUPERINTENDENT

> James C. McKay CHIEF GENERAL COUNSEL

Mary Kay Root DIRECTOR

Alcohol and Gaming Division (505) 476-4875

Boards and Commissions Division (505) 476-4600

Construction Industries Division (505) 476-4700

Financial Institutions Division (505) 476-4885

Manufactured Housing Division (505) 476-4770

> Securities Division (505) 476-4580

Administrative Services Division (505) 476-4800

# New Mexico Regulation and Licensing Department ALCOHOL AND GAMING DIVISION

Toney Anaya Building = 2550 Cerrillos Road = Santa Fe, New Mexico 87505 P.O. Box 25101 = Santa Fe, New Mexico 87505-5101 (505) 476-4875 = Fax (505) 476-4595 = <u>www.rld.statc.nm.us/alcoholandgaming</u>

December 2, 2014

Certified Mail No.: 7009 2250 0000 9386 7976

City of Hobbs Attn: Jan Fletcher 200 East Broadway Hobbs, NM 88240

Re: Lic. No. /Appl. No.: Name of Applicant: Doing Business As: Proposed Location: Appl. No. 929376 Allsup's Convenience Stores, Inc. Allsups Store No. 36 2810 Lovington Hwy Hobbs, New Mexico 88240

ATTENTION: Department or person responsible for conducting or preparing the public hearing for liquor license transfers or issuance of new liquor licenses.

Greetings:

The Director of the Alcohol and Gaming Division has reviewed the referenced Application and granted **Preliminary Approval**; it is being forwarded to you in accordance with Section 60-6B-4 NMSA of the Liquor Control Act.

Within forty-five (45) days after receipt of a Notice from the Alcohol and Gaming Division, the governing body shall hold a Public Hearing in the question of whether the department should approve the proposed issuance or transfer. Notice of the Public Hearing required by the Liquor Control Act shall be given by the governing body by publishing a notice of the date, time, and place of the hearing at least once a week for two consecutive weeks in a newspaper of general circulation within the territorial limits of the governing body, which requires that two weeks of publication must be satisfied before a hearing can be conducted. The notice shall include: (A) Name and address of the Applicant/Licensee; (B) The action proposed to be taken by the Alcohol and Gaming Division; and (C) The location of the licensed premises. The governing body is required to send notice by certified mail to the Applicant of the date, time, and place of the Public Hearing. The governing body may designate a Hearing Officer to conduct the hearing. A record shall be made of the hearing.

THE APPLICANT IS SEEKING A TRANSFER OF LOCATION FOR LICENSE NUMBER 4006 FROM 2810 LOVINGTON HIGHWAY TO 2810 LOVINGTON HIGHWAY.

The governing body may disapprove the issuance or transfer of the license if:

- 1) The proposed location is within an area where the sale of alcoholic beverages is prohibited by the laws of New Mexico. (The governing body may disapprove if the proposed location is within 300 feet of a church or school unless the license has been located at this location prior to 1981 or unless the Applicant/Licensee has obtained a waiver from the Local Option District governing body for the proposed licensed premises).
- 2) The issuance or transfer would be in violation of a zoning or other ordinance of the governing body. The governing body may disapprove if the proposed location is not properly zoned. Because this office is in receipt of a Zoning Statement from the governing body, this is not a basis for disapproval.
- 3) The issuance would be detrimental to the public health, safety, or morals of the residents of the Local Option District. Disapproval by the governing body on public health, safety, or morals must be based on and supported by substantial evidence pertaining to the specific prospective transferee or location and a copy of the record must be submitted to the Alcohol and Gaming Division.

Within thirty (30) days after the Public Hearing, the governing body shall notify the Alcohol and Gaming Division as to whether the local governing body has approved or disapproved the issuance of transfer of the license by signing the enclosed original Page 1 of the Application. The original Page 1 of the Application must be returned together with the notice of publication(s). If the governing body fails to either approve or disapprove the issuance or transfer of the license within thirty days after the Public Hearing, the Director will give Final Approval to the issuance or transfer of the license.

If the governing body disapproves the issuance or transfer of the license, it shall notify the Alcohol and Gaming Division within thirty (30) days setting forth the reasons for the disapproval. A copy of the Minutes of the Public Hearing shall be submitted to the Alcohol and Gaming Division with the notice of disapproval (Page 1 of the Application page noting disapproval).

Sincerely,

Brenda Mares Hearing Officer NM Regulation & Licensing Dept. Alcohol & Gaming Division Phone: 505-476-4548 Fax: 505-476-4595 Email: <u>brenda.mares2@state.nm.us</u>

Enclosures:

- 1. Original Page 1 of the Application (must be signed and returned).
- 2. Copy of Page 2 of the Application, copy of posting certificate, copy of zoning statement

For Alcohol and Gaming Division Use Only         APPROVED       DIRECTOR APPROVAL         DIRECTOR APPROVAL       DATE	V         Local Governing Body of:	SUBSCRIBED AND SWORK 70 before me this <u>16</u> day of <u>September</u> 2014 by <u>Lonnie D. Allsup</u> Orame of Person 555 Mages NOTARY PUBLIC: When the transformer of the second seco	Notary Public Use Only Date September 16, 20	I, (print name) Lonnie D. Allsup, as (title) <u>President</u> being first duly sworn upon oath deposes and says: that he/she is the applicant or is authorized by the applicant to make this application; that he/she has read the same; knows the contents therein contained are true. Applicant(s) agree(s) that if any statements or representations herein are found to be false, the Director may refuse to issue or renew the license or may cause the license to be revoked at any time. You must sign and date this form in the presence of a notary public.	Are alcoholic beverages currently being dispensed at the proposed location? If yes, give license number	Where Li	DBA Name to be used: Allsup's Store No. 36 Phone Number for licensed premises TBD	Allsup's Convenience Stores Inc. P.O. Box 1907, Clovis, New Mexico 88102-1907 575-769-2311 Notice also to: Linda L. Aikin, Esq., 530B Harkle Road, Santa Fe, NM 87505 PH: 505-982-6224 FAX: 505-992-8378	PPLICANT (company or individual): ADDRESS (INCLUDING CITY, STATE, ZIP)	: (check one) Change of Structure Change of Of	Local Option (AGD use)ALCOHOL & GAMINE DIVISION Current Premise Address <u>2810 Lovington Hwy, Hobbs, New Mexico</u>	Application Number	Application fee-       S200.00 Fees are non-refundable         State Liquor License #       4006
		ARY PUBLIC	CIAL SEAL ley Corbell	licant or is authorized b ein are found to be fals					NUMBER	Location			

8. Type of Operation: Lounge Restaurant Package Grocery	7. Attach, on a separate sheet, the detailed floor plan fo walls. This will be the licensed premises. The floor plan SEE EXHIBIT C ATTACHED HERETO AND INCC *If the distance is beyond 300 feet, but less than 400 fe	6. Distance from military installation *(Property line of military installat Miles <u>160MI</u> Name of Military Installation, circle one:	5. Distance from nearest school *(Property line of school to licensed premises- Miles/feet <u>4,200FT</u> Name of school <u>MLILS</u> ELEMENTARY SCHOO	4. Distance from nearest church *(Property line of church to licensed premises- HOBBS FIRST Miles/feet <u>2,200FT</u> Name of church <u>ASSEMBLY OF GOD</u>	3. Premises location is zoned (example C-1) <u>CITY OF HOBBS</u> , If the premises is zoned, attach zoning statement from local govern proposed location. If there is no zoning, attach confirmation from l	A. Owner(s) B. Date and term of lease	Owned by Applicant X Leased by Applicant (attach copy of deed or lease SEE EXHIBITS A-1 AND A-2 ATTACHED HERETO A 2. If the land and building are not owned by Applicant, indicate the following:	1. The land and building which is proposed to be the licensed premises is (check one):	New Mexico PO Box 25101 - Sana Fe, New Mexico
Package Grocery X Racetrack Hotel Other (specify)	7. Attach, on a separate sheet, the detailed floor plan for each level (floor) where alcoholic beverages will be sold or consumed. Show exterior walls, doors, and interior walls. This will be the licensed premises. The floor plan should be no larger than 8 ½ x 11 inches, and must include the total square footage of premises. SEE EXHIBIT C ATTACHED HERETO AND INCORPORATED BY REFERENCE and surveyor must complete a Survey Certificate showing the exact distance. *If the distance is beyond 300 feet, but less than 400 feet, a registered engineer or licensed surveyor must complete a Survey Certificate showing the exact distance.	6. Distance from military installation *(Property line of military installation to licensed premises-shortest distance.) Miles <u>160MI</u> Name of Military Installation, circle one: Kirtland <u>Air Force Base (Albuquerque)</u> , White Sands Missile Range (Las Cruces), <u>(Holloman Air Force Base (Alamogordo)</u> Cannon Air Force Base (Clovis).	ol to licensed premises—shortest distance). ELEMENTARY SCHOOL Address/location of school 200 W COPPER AVE., HOBBS, NM 88240	-shortest distance). Address/location of church <u>800 W BENDER B</u>	NM HAS NOT ADOPTED A ZONING ORDI ment giving location address and type of zone, local government indicating there is no zoning.		ich copy of deed or lease) Other (provide details) ATTACHED HERETO AND INCORPORATED BY REFERENCE indicate the following:	e the licensed premises is (chieck one):	

. .

•



## PLANNING DEPARTMENT

200 E. Broadway Street 575-397-9232 bus Hobbs, NM 88240

September 17, 2014

Melissa Martinez 530 B Harkle Road Santa Fe, New Mexico 87505

RE: Zoning Certification for Convenience Store with beer, wine & full spirits "off premise consumption only" of alcoholic beverages for Allsup's Convenience Store #36 located at 2810 Lovington Highway in Hobbs, NM 88240.

Dear Ms. Martinez:

Pursuant to your request for a Zoning Certification regarding the sale of beer, wine & full spirits alcoholic beverages for off premise consumption only for Allsup's Convenience Store #36 located in Hobbs, NM, please be advised that the City of Hobbs has not adopted a zoning ordinance to regulate land uses and locations of different types of development or specific business uses throughout the City. Consequently, the City of Hobbs has no current regulations which govern zoning districts and/or land uses, use of buildings, or use of vacant land. Therefore, the proposed land use as referred to herein, including the sale of alcoholic beverages for off premise consumption only at the above referenced property in Hobbs, NM is considered a use by right as of this date of September 17, 2014. The proposed use is in conformance with applicable zoning law as of this date.

Please note that the City does have a Major Thoroughfare Plan, Subdivision Regulations, Flood Zone, Fire Zone, Landscaping Regulations, Building Code, Liquor License and other development regulations that must be followed for improvements and changes in building occupancy types, including yard setback requirements. This letter is in regards to that portion of the above referenced real property that exists within the corporate limits of the City of Hobbs, NM on September 17, 2014.

If you have any questions or need further information, please contact me at (575) 397-9351.

Sincerely,

CITY OF HOBBS, NEW MEXICO

Kevin Robinson - Planning Department



#### ALCOHOL & GAMING DIVISION 2550 CERRILLOS ROAD SANTA FE, NEW MEXICO 87505 POSTING CERTIFICATE

DISPENSER (FULL SERVICE) **RESTAURANT (BEER/WINE ONLY)** CANOPY (DISPENSER-C) OTHER: TRANSFER LOCATION

\_\_\_ RETAILER (PACKAGE ONLY) DISPENSER (ON PREMISE ONLY) INTER-LOCAL DISPENSER

\_\_\_ LOTTERY

LICENSE NUMBER / APPLICATION NUMBER:

TRANSFER OF OWNERSHIP & LOCATION TRANSFER OF OWNERSHIP ONLY

X TRANSPER OF LOCATION ONLY

\_\_\_ NEW LICENSE

APPL, NO. 929376

TRANSFERRED FROM:

CURRENT LOCATION:

TRANSFERRED TO:/APPLICANT:

PROPOSED LOCATION: 2810 LOVINGTON HWY, HOBBS, NM

PROPOSED BUSINESS NAME \_\_\_\_\_\_ALLSUP'S STORE NO. 36\_\_\_\_\_

I CERTIFY THAT I HAVE POSTED THE REQUIRED NOTICE OF LIQUOR LICENSE PURSUANT TO SECTION 60-6B-2, NM\$A, AND FURTHER CERTIFY AS FOLLOWS:

- LOCATION POSTED IS WITHIN CORPORATE LIMITS OF: 1.
- LOCATION POSTED IS IN UNINCORPORATED LIMITS OF: 2.
- DISTANCE FROM NEAREST CHURCH IS: 2,200 feet 3. NAME OF CHURCH IS: HOBBS FIRST ASSEMDLY
- DISTANCE FROM NEAREST SCHOOL IS: 3,062 FEES NAME OF SCHOOL IS: MILLS Elementory 4. School
- 40 miles DISTANCE FROM NEAREST MILITARY INSTALLATION: 5. DISTANCE FROM NEAREST MILITARY INSTALLATION: 70 NAME OF INSTALLATION IS CANON AF6, COL IF RURAL, DISTANCE FROM NEAREST EXISTING LIQUOR LICENSE IS: Clovis, NM
- 6, BY STRAIGHT AIRLINE: BY PASSABLE ROAD:
- 7. NOTICE POSTED ON: BUILDING BUILDING UNDER CONSTRUCTION BUILDING BEING REMODELED

DATE POSTED: Oct 24, 2014 annal APPLICANT'S SIGNATURE Wayas Scarber PRINTED

EXPIRATION DATE: NOU, 13, 2014 SI.D. SPECIAL AGENT SIGNATURE DITINEZ 191/05 K PRINTED

BILLBOARD

NÔ BUILDING

спуог 🚛 С	CITY OF HOBBS							
Jlilla COMM	IISSION STAFF SUMMARY FORM							
	ETING DATE: <u>January 5, 2015</u>							
IMPROVEMENT CORPORATION IN AN	IVE FINANCIAL PARTICIPATION WITH LEA COUNTY COMMUNITY I UPDATED LOCAL CENSUS REPORT AND GROWTH FORECAST RSTY OF NEW MEXICO'S BUREAU OF BUSINESS AND ECONOMIC							
DEPT. OF ORIGIN: Office of the City M DATE SUBMITTED: December 29, 201 SUBMITTED BY: JJ Murphy – City M	14							
University of New Mexico's Bureau of Bus of local census and forecast growth throug for geographic sub-areas. Total cost to requesting the Municipality to participate in	Improvement Corporation (LCCIC) has engaged the services of the siness and Economic Research (BBER) to conduct an updated estimate to the scope of study will be county wide with data extrapolated LCCIC will be in the range of \$105,000 to \$120,000 and LCCIC is n an amount not to exceed \$25,000. Additionally, LCCIC is also seeking bunty, City of Lovington, EDC of Lea County and the J.F. Maddox							
Fiscal Impact:	Reviewed By:							
Approval of this resolution will cause the 010125-42601.	e City to incur a maximum expense of \$25,000.00 in fund 001-							
Attachments: Resolution, Funding F	Request from Lea County Community Improvement Corporation.							
Legal Review:	Approved As To Form:							
Recommendation:								
Staff recommends consideration of th	he Resolution to approve the commitment to LCCIC.							
Approved For Submittal By:	CITY CLERK'S USE ONLY COMMISSION ACTION TAKEN							
Department Director City Manager	Resolution No.         Continued To:           Ordinance No.         Referred To:           Approved         Denied           Other         File No.							

#### CITY OF HOBBS

#### RESOLUTION NO. <u>6239</u>

#### A RESOLUTION TO APPROVE FINANCIAL PARTICIPATION WITH LEA COUNTY COMMUNITY IMPROVEMENT CORPORATION IN AN UPDATED LOCAL CENSUS REPORT AND GROWTH FORECAST THROUGH 2020 PRODUCED BY UNIVERSTY OF NEW MEXICO'S BUREAU OF BUSINESS AND ECONOMIC RESEARCH.

WHEREAS, the LCCIC has engaged UNM's BBER to conduct an updated local census as of 2015 and forecast growth through 2020; and

WHEREAS, the City of Hobbs recognizes the need to have accurate and timely population numbers, as a planning tool to provide municipal services to those living and working within our community; and

WHEREAS, the City of Hobbs also recognizes the need for this information as a tool utilized by outside Developers to support their economic investment into our community; and

WHEREAS, the City of Hobbs recognizes the need for this information, as stated above, and has determined that BBER is competent and capable of delivering necessary and informative data to LCCIC to be shared with the Municipality.

NOW, THEREFORE BE IT RESOLVED BY THE GOVERNING BODY OF THE CITY OF HOBBS, NEW MEXICO, that the City of Hobbs hereby approves a commitment of financial participation with LCCIC in an amount not to exceed Twenty Five Thousand Dollars (\$25,000) for an updated local census as of 2015 and forecast growth through 2020 study and reports to be produced by University of New Mexico's Bureau of Business and Economic Research.

PASSED, ADOPTED AND APPROVED this 5th day of January, 2015

ATTEST:

SAM D. COBB, Mayor

JAN FLETCHER, City Clerk

## LEA COUNTY COMMUNITY IMPROVEMENT CORPORATION

220 West Broadway, Suite 200 Post Office Box 2588 Hobbs, New Mexico 88241-2588

December 11, 2014

Mr. J. J. Murphy, Manager The City of Hobbs 200 East Broadway Hobbs, NM 88240

#### Dear J.J. Murphy,

Things have changed significantly in Lea County since the 2010 Census. Since the last census, Lea County has become the most populous county in southeast New Mexico. Similarly, the local municipalities and school districts have grown considerably. As a result, uncertainty exists with respect to the actual populations in the county and each of its five municipalities. The amount of growth realized would seem to demand more up to date information. Private developers and local governmental units need up to date population-related information in order to commit new investments throughout the county.

Accordingly, the Lea County Community Improvement Corporation (LCCIC) has decided to once again engage the University of New Mexico's Bureau of Business and Economic Research (BBER) to conduct an updated estimate of local census as of 2015 and forecast growth through 2020. LCCIC engaged the BBER to conduct a similar estimate in 2006 and forecast through 2010. BBER's forecast through 2010 furned out to be remarkably accurate and our expectations are consistent for their work in an updated census and forecast in this new engagement.

Our desire is to spread both the benefit and cost appropriately throughout Lea County for this engagement. In this regard, we are seeking funding support from the City of Hobbs, the City of Lovington, and the J. F Maddox Foundation for more local benefit and Lea County for countywide benefit. The cost of the engagement is expected to be in the range of \$105,000 to \$120,000. A copy of the BBER proposal is attached.

We are requesting that the City of Hobbs Commission consider a contribution of \$25,000 to LCCIC in support of a census update and forecast. The balance of the cost will be raised through financial contributions from Lea County, City of Lovington, and the J. F Maddox Foundation. It is, however, important to start this project as timely as possible in order to realize its full benefits throughout the county.

As you know, LCCIC is tax-exempt under section 501(c) (3) of the IRS Code as a public charity. LCCIC is comprised of representatives appointed by the Lea County Commission, the Hobbs City Commission, the Lovington City Commission, the Beconomic Development Corporation of Lea County, and the J. F Maddox Foundation.

We look forward to learning of the Commission's response at its earliest convenience. In the meantime, please feel free to contact me with questions.

Sincerely,

President

Enclosure (

Ulth P. Any Debra Hicks

)ECEDVED DEC 15 2014

#### STATEMENT OF WORK

The University of New Mexico's Bureau of Business and Economic Research (BBER) and Geospatial and Population Studies (GPS) were requested by Dennis Holmberg on behalf of the Lea County Community Improvement Association to develop a proposal to undertake a population and economic analysis for Lea County similar to that provided for Lea County in the context of the larger region back in 2007. BBER and GPS are proposing to conduct a regional audit that will be a dynamic, strategic analysis and shall analyze the historic and existing characteristics of Lea County as well as projecting future economic activity (i.e., growth of employment and earnings, changing industrial composition, changing occupational mix) and the composition of future population growth across the county over the next 5 years. The goal is to update the Census by providing detailed estimates of population and economic characteristics across the county and detailed 5-year forecasts of future population and employment.

Task 1. Initial Scoping. Review the recent history of the Lea County economy and demographics. Identify stakeholders within Lea County, including employers and employer organizations, unions, economic development entities, social service entities, community-based organizations, educational institutions and training organizations. Surface issues regarding economic development potential.

- A. <u>Do a preliminary examination of the available secondary data</u>, (e.g., Census 2010 and the American Community Survey data on Lea County and Lea County communities, Quarterly Census of Employment and Wages).
- B. <u>Analyze secondary data to provide a general overview of the area's demographic and economic characteristics and trends</u>. The analysis will help guide further research and determine the information to be collected from local sources
- C. <u>Review literature on developments in oil and gas counties</u> elsewhere and methodologies used in estimating/projecting employment and population. Discuss with local demographers and other experts.
- D. <u>Identify</u> major employers and economic development and other organizations which should be included as <u>stakeholders</u>.
- E. <u>Conduct a site visit</u>, touring Hobbs, Lovington, Eunice and the outlying areas of the county to include Jal and Tatum.
- F. <u>Working with contractor, identify and meet individually with key people</u> involved in economic development organizations, with government officials and with others, to get their perspectives on the Lea County economy, the major players, problems and opportunities.
- G. <u>Prepare a short report</u>, discussing Lea County and Lea County sub-areas, identifying stakeholders, and exploring major economic development and workforce development issues to be examined

#### FINAL PROPOSAL University of New Mexico Bureau of Business and Economic Research & Geospatial and Population Studies Scope for Lea County Study, 2014-15

Task 2. Collect Data Relevant to Estimates and Projections of employment variables and population.

- A. <u>Consider alternative methodological approaches</u>. We will scope and consider methodological approaches based upon historical diagnostics and the stated goals of the study.
- B. Prepare data for population estimates and forecasts
  - 1. Collate microdata on births, deaths, residential construction, and E911 structure points
  - 2. Compile of Census data from 1990, 2000, 2010 and earlier
  - 3. Conduct geographic "normalizations" to ensure concordance of municipal and other relevant geographic boundaries in historical datasets
  - 4. Request assessor parcel and utility data from local sources
  - 5. Communicate with BBER regarding the employment data needed for population analysis
- C. Plan and conduct geographic field survey for population estimates and forecasts.
  - 1. identify areas of gaps in microdata coverage through GIS-based microtargeted assessment (in-office)
  - 2. Conduct field site visits to areas of undercoverage or requiring case-resolution
  - 3. Incorporate data into final geodatabase for modeling.
- D. Prepare data on the economy and on employment and earnings
  - 1. Assemble historical data from a variety of sources on the Lea County economy and the economy of sub-areas. Sources to include building permit data, data from the American Community Survey, Quarterly Census of Employment and Wages and other BLS databases, the NETS database culled from Dun and Bradstreet data on individual employers, Bureau of Economic Analysis
  - 2. Analyze data and determine where gaps exist to be supplemented by field research and phone interviews.
- E. <u>Conduct semi-structured interviews</u> regarding the economy and particular industries on site and by phone. If feasible, design and implement an email survey of businesses.
  - 1. Working with contractor, identify key people in different industries/communities who should be interviewed.
  - 2. Develop survey scripts to be used in conducting semi-structured interviews.
  - 3. Conduct business surveys and field research.

#### FINAL PROPOSAL University of New Mexico Bureau of Business and Economic Research & Geospatial and Population Studies Scope for Lea County Study, 2014-15

 Collect and analyze data and incorporate into data to be used in estimating and projecting employment.

Task 3. Analysis of the dynamics of labor demand and supply in Lea County, including in- and out-migration

- A. Analysis of labor supply will examine the current and potential supply of labor available to Lea County employers. Sources of data include various data sets and reports produced by the Census Bureau and the Department of Labor, including the Bureau of Labor Statistics and the NM Department of Workforce solutions. (Assembled in Task 2. D). This research will describe the employed and unemployed persons, identify the industries employing large portions of county residents, the occupations held by employed residents, and the relationships between demographic characteristics (such as age and gender) and education and employment. Use of PUMS microdata should enables us to examine demographic and socio-economic characteristics of individuals who commute, who migrate, etc. Those persons not participating in the labor force will also be examined in an attempt to determine the population of discouraged and other marginally attached workers and some of their general characteristics, such as age and geographic location. We would also plan to talk with social service providers, educators, employers and others regarding the existing labor supply.
- B. Analysis of Labor Demand will expand on the analysis of secondary data, assessing current and future labor requirements of existing employers and exploring the needs of those employers, like LES, which have made major facility investments in the area as well as of other proposed/planned projects. We would plan to focus particular attention on the oil and gas industry, so as to better understand how needs for labor may vary depending upon oil (and gas) prices. We will also attempt to identify portions of the local economy showing potential for employment and business growth. Analysis of future labor demand is critical for making population projections as well as forecasting economic variables.
  - 1. <u>Analyze occupational needs and lob skill requirements</u> of existing employers using secondary data sources.
  - 2. <u>Continue efforts to survey</u> or otherwise talk with a representative group of large and small employers in different industries regarding current and expected future vacancies and their labor force requirements, challenges, etc. Analyze the results.
  - 3. <u>Collect data on the lobs, pay, and education, training, and skill requirements of any</u> new jobs to be created by LES and other projects.
  - 4. <u>Using IMPLAN and/or the FORUNM model simulate the additional jobs</u> that may be supported (indirect and induced) within the region from those identified in C. Analyze labor force requirements of these jobs.
  - 5. Compile results.

#### Task 4. Produce Employment and Population Estimates and Projections

#### A. Produce estimates and five-year forecasts of employment

- 1. <u>Compile data on the US economy</u> (e.g., history and forecasts of oil prices from HIS Global Insight) and New Mexico (from BBER's FOR-UNM model) that will be used in preparing 5-year forecasts of Lea County employment variables..
- 2. <u>Specify different models to forecast employment variables and run</u>. Review statistics on goodness of fit and perform other diagnostics.
- 3. Finalize best models.
- 4. Produce 5-year forecasts under alternative assumptions, e.g., different oil price scenarios.

#### B. Produce population estimates and five-year forecasts

- <u>Define modeling framework and forecast scenarios</u>. Using local inputs, GPS demographers will define scenarios relevant to the use of the forecasts. Existing evidence suggests that such scenario building enhances the usefulness and accuracy of demographic forecasts. Methods will be chosen based on their correspondence to the goals of the study—a key component will be to decide upon the extent to which recently observed, short-term patterns and anticipated trajectories will be built into the modeling framework.
- 2. <u>Technical development of forecasts</u>. Code development for producing projections, applying appropriate controlling and QA/QC algorithms (such as error-checking), and incorporating ancillary information.
- 3. <u>Draft set production and review</u>. A draft set of five-year forecasts will be produced and submitted for review and comment to the Maddox Foundation as well as to other local stakeholders identified in the scoping process described in Task 1.
- 4. <u>Revision of draft set and formulation of final set</u>. Appropriate revisions will be made to the draft set in light of stake holder inputs and forecast diagnostics. A final set will be produced based on these inputs.

Task 6. Write up results, including population forecasts tabulated by year to indicate demographic composition for county and sub-county geography. Prepare brief report on findings for distribution and make presentation.

#### FINAL PROPOSAL University of New Mexico Bureau of Business and Economic Research & Geospatial and Population Studies Scope for Lea County Study, 2014-15

#### BUDGET

The total budget for Phase 1 is estimated to be \$105,000, including applicable UNM overhead. This is a fixed price contract. A breakdown of cost by task is provided below. Payment for this project will be made in three monthly payments of \$26,250, with a fourth and final payment of \$26,250 due upon completion and delivery of an approved and acceptable work product, which will include report and a presentation of findings.

# Breakdown of Costs by Task

Initial Scoping, Field Work	\$	18,000
Data Collection	\$	25,500
Analysis of Labor Supply & Demand	\$	24,500
Estimates & Projections	\$	23,500
Report & Presentation of Findings	<u>\$</u>	13,500
	\$	105,000

#### TIME FRAME

The initial scoping could begin immediately, with a trip to Lea County scheduled in early February. The work on Task 2 would begin as soon as the contract is signed. We would hope to complete our assembly of secondary data and to identify data gaps prior to our February trip and would be prepared to make a presentation to the community on the project and to elicit their suggestions and support in our data-gathering efforts. The February visit would include a tour of other Lea County communities, with scheduled stops to explain our work and get a local perspective as well as to collect data and fill identified data gaps. Thus some of the field work could be done during our initial scoping visit. We anticipate the need for another trip to complete the field work both for the labor market analysis and for the detailed population projections, and would try to schedule in March or April. The labor market analysis is expected to take at least a month. The estimates and projections depend to some extent on this analysis and are expected to take at least a month. We should have preliminary estimates and projections by July 2015 and a draft before the end of the month. A final presentation could be made in late July or August, depending upon schedules.

# CITY OF HOBBS COMMISSION STAFF SUMMARY FORM

CINOF ALL

MEETING DATE: January 5, 2015

# SUBJECT: APPROVE A DEVELOPMENT AGREEMENT WITH SOMBRA HOMES, LLC. CONCERNING THE DEVELOPMENT OF MARKET RATE SINGLE FAMILY HOUSING LOCATED WITHIN MULTIPLE SUBDIVISION.

DEPT. OF ORIGIN: Planning Division DATE SUBMITTED: December 29, 2014 SUBMITTED BY: Kevin Robinson – Planning Department

**Summary**: The City of Hobbs is proposing to enter into a Development Agreement with Sombra Homes, LLC, concerning the development of vacant property located within multiple Subdivision. The property is being developed as market rate single family units, comprised of 5 units ranging in size from 2,200 to 3,500 of heated and cooled square footage.

Staff has been using criteria as established in RFP #440-11 and RFP #443-12 to construct Development Agreements, for Commission Approval, to incentivize the production of Market Rate Rental and Market Rate Single Family housing. The incentive funds are available supporting the installation or reimbursement of public infrastructure only, and units eligible for an incentive must receive a Certificate of Occupancy prior to receiving the incentive. Staff has been using the following criteria for each Agreement presented to the Commission:

- 1. Incentive not to exceed \$10.00<sup>N</sup> north of Sanger or \$20.00<sup>N</sup> south of Sanger (living area only)
- 2. Incentive not to exceed \$10,000.00 per unit
- 3. Incentive not to exceed \$181.00 per lineal front footage of complete public infrastructure; and
- 4. Incentive not to exceed \$500,000.00 per Agreement.

Most of the undeveloped lots abut streets containing complete public infrastructure installed after 2006. Developers maximum eligible request is \$35,000.00 in incentives requiring each unit to meet or exceed 700 point for the format of the street of the

Fiscal Impact:

Reviewed By:\_\_\_\_

Fipance Department

The Developer Agreement would require a reclassification of funds from Account #010100-44901-171 into the Market Housing Account #010100-44901-162 in the amount of \$35,000.00.

Attachments: Resolution, Development Agreement and Developers Proposal.

Legal Review:

Approved As To Form:
City Afforney

**Recommendation:** 

Staff recommends that the Commission consider approving the attached Development Agreement.

Approved For Submittal By: Lan Lancon Department Director City Manager		RK'S USE ONLY ON ACTION TAKEN Continued To: Referred To: Denied File No
---	--	--

.

#### CITY OF HOBBS

# RESOLUTION NO. <u>6240</u>

# A RESOLUTION TO APPROVE A DEVELOPMENT AGREEMENT BETWEEN SOMBRA HOMES, LLC, AND THE CITY OF HOBBS CONCERNING THE DEVELOPMENT OF MARKET RATE SINGLE FAMILY HOUSING LOCATED WITHIN MULTIPLE SUBDIVISION.

WHEREAS, the City of Hobbs is proposing to enter into a Development Agreement with Sombra Homes, LLC, concerning the development of market rate single family housing; and

WHEREAS, the aforementioned Development Agreement allows for an incentive of reimbursement of public infrastructure for this type of development, said agreement being in the best interest of the City.

NOW, THEREFORE BE IT RESOLVED BY THE GOVERNING BODY OF THE CITY OF HOBBS, NEW MEXICO, that

1. The City of Hobbs hereby approves the Development Agreement, which is attached hereto and made a part of this Agreement as Exhibit #1 and the Mayor, and\or his designee, is hereby authorized to execute the Agreement.

2. That City staff and officials are authorized to do any and all deeds to carry out the intent of this Resolution.

PASSED, ADOPTED AND APPROVED this <u>5<sup>th</sup></u> day of <u>January</u>, 2015.

Sam D. Cobb, Mayor

ATTEST:

Jan Fletcher, City Clerk

# Sombra Homes, LLC

# **Daniel Torres**

# Residential Projects for Del Norte Heights, Windsor Estates,

# and Westminster Estates

# PROJECT DESCRIPTION:

This project will consist of development and construction of single-family homes on 5 lots in Hobbs. The lots are located in three developed neighborhoods of North Hobbs.

The project will consist of five different and unique floor plans. The square footage ranges from 2200 sq ft to 3500 sq ft.

All elevations will include stone work, with either brick or stucco exterior, as well as upgraded exterior lighting and front landscaping. The goal is to continue building high end homes that fit in with each of these developed neighborhoods.

Proposed site plans, floor plans and elevations are included for review.

# **PROJECT NARATIVE:**

The project will be developed by Daniel Torres of Sombra Homes, LLC. Daniel Torres is a local resident of Lea County, currently residing in Hobbs with his family. Torres currently lives in the Del Norte Heights neighborhood, where two of the five new construction homes will be built. Torres initiated the first residential construction of the neighborhood since 2007.

He has already built homes in the Del Norte Heights neighborhood, all of which have sold rapidly, keeping the market value high in the area. With building plans in Windsor estates to come.

Torres specializes in high end residential properties with unique floor plans and upgraded interior finishes with attention to detail.

1601 Chico, http://www.cornerstone-residential.com/ClientFiles/14095-14081

1606 Camino Del Arco, http://www.cornerstone-residential.com/ClientFiles/14096-140729.pdf

Lot 27 Breanna St. http://www.cdgmidland.com/ClientFiles/14173-141014.pdf

Lot 26 Breanna St http://www.cdgmidland.com/ClientFiles/14172-141008.pdf

Lot 1 Westminster Hard Copy only

Breakdown of improvements to each project are as follows:

Del Norte Heights: (2 lots)

- Cut driveway Approach x2 800.00 Total 1600.00
- Installation of sidewalks etc 1601 Chico 640 sq feet @ 4.00 Total 2560.00 Corner Lot, 1606 Camino Del Arco 304 SQ feet @ 4.00 Total 1216.00

Windsor Estates: (2 lots)

- Cut driveway x2 800.00 Total 1600.00
- Installation of new sidewalks etc 260sq feet per lot @4.00 Total 2080.00

Westminster Estates: (1 lot) Corner Lot

- Cut driveway approaches 1600
- Installation of sidewalks 948sq feet @ 4.00 Total 3792.00

### HOUSING DEVELOPMENT AGREEMENT BETWEEN THE CITY OF HOBBS AND SINGLE FAMILY HOUSING DEVELOPER

THIS AGREEMENT is entered into on this <u>15<sup>th</sup></u> day of <u>December</u> 2014 by and between the City Of Hobbs, New Mexico, a municipal corporation (hereinafter "City"); and <u>Sombra Homes</u>, <u>LLC</u>, <u>1611 W. Camino Del Arco</u>, <u>Hobbs</u>, <u>NM 88240</u>, (hereinafter "Developer") for the purpose of delivering Housing Developer Services to be provided to the City.

### **RECITALS:**

\*\* The City requires to contract with a Housing Development Company to deliver Single Family Market Rate Housing to the Citizens of Hobbs, New Mexico.

\*\* Developer has submitted a proposal to the City to deliver the required Housing Developer Services work for <u>5</u> market rate single-family units within various Subdivisions.

NOW, THEREFORE, the City of Hobbs and Developer do hereby agree as follows:

# A. <u>Work To Be Performed</u>.

1. The Developer shall furnish to the City its Professional Housing Developer Services for certain work regarding the Hobbs Single Family Housing Project. All single family structures completed under this agreement shall be located within the municipal boundaries as per the incentive request proposal, which is attached hereto and made a part of this Agreement as Exhibit #1.

2. Developer shall furnish to City its professional Housing Developer Services as provided by this Agreement. The specific duties include the production and delivering to the public market Single Family Market Rate Housing Units in Hobbs. Produced Units receiving an infrastructure incentive reimbursement shall not now or in the future be utilized in a pecuniary manner by renting, leasing, exchanging or bartering habitation privileges to the property for a period of no less than 30 days at a time. The Developer shall build <u>5</u> Units of market rate housing on the property identified in the Developer's Proposal.

3. Specific activities required are to develop privately owned real property in the City including designing, building and transferring to the public individual market rate single family housing units. For proposals deemed to best meet the needs of the City, the City shall provide financial incentives in the form of a subsidy for that portion of public infrastructure serving each individual unit. The City's subsidy may include any or all of the following funding assistance from the City:

a) The City will reimburse a developer if the selected housing site(s) has installed infrastructure dedicated and accepted after 2006. Infrastructure installed prior to 2006 will not be eligible for reimbursement. The aforementioned infrastructure will be reimbursed at a "pro rata rate" per lineal foot of parcel frontage abutting the public infrastructure, providing the following is in place; water, sewer, curb, gutter, sidewalk and paving. The "pro rata rate" shall represent a portion of the costs for public infrastructure, including but not limited to valves, fire hydrants, manholes, utility lines, pavement, curb and gutter, etc., and not to exceed the costs as follows:

Water: Twenty Five (\$25) per equivalent front foot of lot to which water service is provided; Sewer: Thirty Five (\$35) per equivalent front foot of lot to which sewer service is provided; Street: Ninety (\$90) per equivalent front foot of lot to which street is provided; Sidewalk: Thirty (\$30) per equivalent front foot of lot to which sidewalk (includes driveway with ADA accessible path) is provided;

Corner Lot Front Foot distances shall be based on the average of the front and side lot dimension bordering public infrastructure, which are eligible for pro rata rate defined above.

Based on quantities of required publicly owned infrastructure installed with the project, the City Engineer shall determine if the value of the infrastructure is adequate as an equal exchange of value for the amount of City subsidy contributed to the housing project. The City Engineer shall resolve any issues concerning value or extent of infrastructure and amount of square footage of constructed housing units. Specifically, the City Engineer will determine the value or unit costs of the publicly owned infrastructure according to the City of Hobbs Annual Pavement/Concrete Work Program, Contract #1430-09, as updated or amended; and the City of Hobbs Annual Utility Work Program, Contract #1442-09, as updated or as amended.

b) Cash payments to the Developer shall be paid by the City on a square foot unit basis, and per Developer's proposal, based on the following maximum subsidy schedule:

\*\* Housing subsidy in infrastructure costs shall be paid by the City up to \$20/square foot (SF) of finished heated and cooled living space in housing units, maximum of \$20,000 per structure, in each approved project constructed south of Sanger Street, and \$10/square foot (SF) for the same north of Sanger Street, maximum of \$10,000 per structure.

During the construction process, the City Engineer may determine that the value of the publicly owned dedicated infrastructure on a project is less than the value of the City subsidy proposed to be contributed to the housing project pursuant to this Agreement, based on quantities of required publicly owned infrastructure installed with the project. In such an instance, the City Engineer may authorize payment of only a portion of the total subsidy originally allocated to the project by the City Commission.

#### c) <u>Payment For Services</u>.

1) The City shall pay for said services at the rates agreed to and as specified above in the Infrastructure details and the Developer's proposal, as shown herein. Payment will not be made by the City until the construction of the project has been received and accepted by the City as being in compliance with the plans and City specifications, based on this Agreement.

2) The total compensation to be paid to the Developer during the term of this Agreement shall not exceed Thirty Five Thousand Dollars (\$35,000.00), unless the Agreement is amended by the City Commission.

3) City subsidy shall be paid when each individual single family unit is complete and certificate of occupancy is issued. Payment will be made within fifteen (15) days following a written request from the Developer and upon City inspection of project completion. 4) Produced Units receiving an infrastructure incentive reimbursement shall not now or in the future be utilized in a pecuniary manner by renting, leasing, exchanging or bartering habitation privileges to the property for a period of no less than 30 days at a time. Such usage either now or in the future, for a period not to exceed 10 years from date of issuance of a C.O., shall require Developer to return any incentive funds received for any unit thus utilized, upon demand by the City. Developer shall record a "Declaration of Restrictive Covenants", attached hereto as Exhibit 1, to restrict such usage and to notify parties involved in future conveyances.

# d) <u>Construction Requirements</u>:

1. Construction shall be of energy-efficient design per New Mexico Energy Conservation Code 2009, utilizing either stucco or brick on the exterior of all buildings. Landscaping to meet minimum City Landscaping standards will be required.

# B. <u>Assignment of Agreement</u>.

This Section refers to assignability of this Agreement, and not to assignability of the Project to be developed for housing. Developer shall not assign or transfer any interest in this Agreement. Except that Developer is permitted, upon City approval, to assign its interest to a Partnership or Corporation in which the Developer is the principal party or to an affiliated company, working with the Developer on the Project. Subject to the foregoing provision, this Agreement shall inure to the benefit of and be binding upon the parties to this Agreement and their respective successors and assigns; provided that upon any assignment of this Agreement by either party, the other party shall not be released from any obligation under, or liability accruing pursuant to this Agreement. Consent shall not unreasonably be withheld by either party.

# C. Insurance Requirements and Hold Harmless Provision.

1. Developer agrees to obtain and maintain appropriate insurance during the course of the work program with the City of Hobbs, as follows, and shall indemnify and hold harmless City, its employees, agents, officers and officials from any and all claims, losses, causes of action, and/or liabilities resulting from the conduct, negligence, errors or omissions of Developer or any employee or agent of Developer while engaged in performing the services called for herein. Developer will provide a current Certificate of Insurance to be attached to this agreement, with the City of Hobbs as shown as an additional insured party.

2. The Developer shall maintain insurance coverage for General Liability, Automobile Liability, Errors and Omissions Insurance, and Workers' Compensation, subject to review and approval of the City Attorney.

# D. <u>Governing Law and Provisions</u>

1. This Agreement shall be governed by the laws of the State of New Mexico. Jurisdiction and venue relating to any litigation or dispute arising out of this Agreement shall be in the District Court of Lea County, New Mexico, only. If any part of this contract shall be deemed in violation of the laws or Constitution of New Mexico, only such part thereof shall be thereby invalidated, and all other parts hereof shall remain valid and enforceable.

2. If any party is found by a court to have breached this Agreement, the breaching party

agrees to pay all reasonable costs, attorney's fees and expenses that shall be made or incurred by another party in enforcing any covenant or provision of this Agreement, including the expenses of in house counsel.

# E. <u>Final Payment and Release of Claims</u>.

1. Developer, upon final payment of all amounts due under this Agreement, releases the City and its officers and employees from all liabilities, claims and obligations whatsoever arising from or under this Agreement.

2. City, upon Developer's final completion of all work items and covenants required of the Developer under this Agreement, shall release the Developer from all liabilities, claims and obligations whatsoever arising from or under this Agreement, on the day that is ten (10) years following the date of the City's issuance of a final certificate of occupancy on the Project.

### F. <u>Amendments</u>.

This Agreement shall not be altered, changed, or amended except by written instrument approved and executed by both parties hereto.

#### G. <u>Breach</u>.

1. The following events constitute a breach of this Agreement by Developer:

a) Developer's failure to perform or comply with any of the terms, conditions or provisions of this Agreement.

2. The following events constitute a breach of this Agreement by City:

a) City's failure to perform or comply with any of the terms, conditions or provisions of this Agreement, including making timely and appropriate payments to the Developer.

#### H. Remedies Upon Breach.

1. Any party may sue to collect any and all damages that may accrue by virtue of the breach of this Agreement.

2. If any party is found by a court to have breached this Agreement, the breaching party agrees to pay all reasonable costs, attorney's fees and expenses that shall be made or incurred by another party in enforcing any covenant or provision of this Agreement.

3. If Developer fails to complete design plans and obtain a City Building Permit for a single family market rate unit within the initial two hundred seventy (270) day period following the execution of this Agreement, this Agreement shall be automatically terminated.

I. Notice.

All notices given pursuant to or in connection with this Agreement shall be made in writing and posted by regular mail, postage prepaid, to the City, ATTN: City Attorney, 200 E. Broadway, Hobbs, NM 88240; to Developer ATTN and <u>Sombra Homes, LLC</u>, <u>1611 W. Camino Del Arco</u>, <u>Hobbs</u>, <u>NM 88240</u> and to such other address as requested by either party. Notice shall be deemed to be received on the fifth day following posting.

#### J. <u>Entire Agreement</u>.

The foregoing constitutes the entire agreement between the parties hereto and may be modified only in writing by the parties hereto.

IN WITNESS WHEREOF, the parties hereto have executed this Agreement the day and year first written above.

City of Hobbs	Developer
By: Sam D. Cobb, Mayor	By: Daniel Torres, Managing Member
ATTEST:	APPROVED AS TO FORM:
JAN FLETCHER, City Clerk	Mike H. Stone, City Attorney

	•	
Hobbs	CITY OF H COMMISSION STAFF S MEETING DATE: _J	SUMMARY FORM
LETTER OF FINANCIAL	SUPPORT TO TIERRA REA	DABLE HOUSING FUNDING COMMITMEN LTY TRUST FOR A PROPOSED AFFOR THE INTERSECTION OF YESO AND JEFFE
DEPT. OF ORIGIN: Plan DATE SUBMITTED: Dec SUBMITTED BY: Kev		nent
housing complex on devel Developer has requested Development Cost is \$12,8 in scoring toward LIHTC fur the development and const project must be considered The Project must also be an The Resolution proposes th	oper owned property located s a Local Contribution of \$1,285 45,000.00 so a local contribution nding. Resolution #1050 authoriz ruction of affordable housing pro I as an Affordable Housing Pro oproved and funded by the NMM at the City make a conditional of	ance and develop a 60 unit affordable mult buthwest of the corner of Yeso and Jefferso 0,000.00 in financial assistance. The projects in of 10% of TDC would earn the Developer 10 tes the City to extend financial incentives to st bjects for multi-family housing. In order to qual ect according to the City's Affordable Housing FA and comply with State MFA rules.
\$1,285,000.00, and waiver state and developed. The	of development fees to Tierra I	Realty Trust if the proposed project is funded as approval to the Project and commits the f
Fiscal Impact:		Reviewed By: Finance Departmen
	he City to incur a maximum ex 9, if the application is funded by	pense of \$1,285,000.00 for affordable housir / NMMFA.
Attachments: Resolu	lion, Draft Letter of Commitmer	nt, Funding Request from Tierra Realty Trust.
Legal Review:	A	oproved As To Form:City Attorney
Recommendation:		
Staff recommends cons Trust.	sideration of the Resolution	to approve the commitment to Tierra
Approved For Sub	nittal By:	CITY CLERK'S USE ONLY COMMISSION ACTION TAKEN
Department Di		Continued To: Referred To:
City Manag	Other	Denied File No

• •

#### CITY OF HOBBS

#### RESOLUTION NO. 6241

#### A RESOLUTION TO APPROVE AN AFFORDABLE HOUSING FUNDING COMMITMENT AND LETTER OF FINANCIAL SUPPORT TO TIERRA REALTY TRUST FOR A PROPOSED AFFORDABLE HOUSING COMPLEX TO BE LOCATED SOUTHWEST OF THE INTERSECTION OF YESO AND JEFFERSON, PHASE 2 OF PLAYA ESCONDIDA.

WHEREAS, the City Commission has previously approved Tierra Realty Trust as a qualified housing developer of affordable multi-family housing and certified this company as a "Pre-Qualifying Grantee"; and

WHEREAS, Tierra Realty Trust intends to submit an application to the NMMFA for a 60 unit affordable multi-family project located in the SW corner of Yeso and Jefferson, Phase 2 of Playa Escondida; and

WHEREAS, a proposed letter of financial support is attached to this resolution, along with the local contribution funding request to the City from Tierra Realty Trust.

NOW, THEREFORE BE IT RESOLVED BY THE GOVERNING BODY OF THE CITY OF HOBBS, NEW MEXICO, that

1. The City of Hobbs hereby approves the Letter of Financial Support for the proposed Affordable Multi-Family Housing Project, and the Mayor is hereby authorized to sign the letter, a copy of which is attached hereto as Exhibit "A" and made a part of this Resolution.

2. The City of Hobbs hereby approves a commitment of financial support in an amount not to exceed One Million Two Hundred Eighty Five Thousand Dollars (\$1,285,000) as a contribution to Tierra Realty Trust, under the City of Hobbs Affordable Housing Funding Programs, subject to NMMFA funding.

PASSED, ADOPTED AND APPROVED this <u>5<sup>th</sup></u> day of <u>January</u>, 2015

ATTEST:

SAM D. COBB, Mayor

JAN FLETCHER, City Clerk

Office of the Mayor



200 E. Broadway St. Hobbs, NM 88240 575-397-9206 bus 575- 397-9227 fax

City of Hobbs, New Mexico

January 5, 2015

е. А

Mr. Stephen G. Crozier Tierra Realty Trust, LLC 440 Gausteo Street Santa Fe, NM 87501

RE: City of Hobbs issuance of a Letter of Financial Support and Conditional Approval of Tierra Realty Trust's Application for Affordable Housing Incentive Funding.

Dear Mr. Crozier:

This letter is an affirmation that the City of Hobbs welcomes and supports Tierra Realty Trust's proposed 60 unit affordable multi-family housing complex, to be located southwest of the intersection of Yeso and Jefferson, Phase 2 of Playa Escondida, in the City of Hobbs.

The City Commission has approved a commitment of financial support in an amount not to exceed One Million Two Hundred Eighty Five Thousand Dollars (\$1,285,000.00) as Gap Financing to Tierra Realty Trust's proposed affordable multi-family housing complex, under the City of Hobbs Affordable Housing Funding Programs, and subject to the conditions as stated in the attached Resolution. Also, the City shall waive all applicable City development fees including building permit fees and utility connection fees on the project. These commitments are subject to approval and funding of your project by NMMFA, City governmental appropriations and/or referendum. This offer will expire on December 31, 2015.

The proposed multi-family housing development will be subject to all rules, regulations and requirements as promulgated within the City of Hobbs Municipal Code, Major Thoroughfare Plan, Building Codes and Fire Codes. This project will require full buffering from adjacent properties, drainage improvements that reduce post development off site discharge and a security system tied into the Hobbs Public Security System. Additionally, the property will be subject to a long term maintenance agreement to maintain the exterior in an "as new" condition to include building facades, landscaping, lighting and any public hardscape.

If we can be of any assistance during the development process please feel free to call us. Should you or your staff have any questions please contact JJ Murphy, City Manager at (575) 397-9206. We look forward to working with you.

Sincerely,

CITY OF HOBBS, NEW MEXICO

Sam D. Cobb -- Mayor

# REQUEST FOR CITY FUNDING FOR ESSENTIAL WORKFORCE HOUSING

9% Housing Tax Credit

# SUBMITTED TO

# THE CITY OF HOBBS

ΒY

# TIERRA REALTY TRUST, LLC

# FOR

# PLAYA ÉSCONDIDA-PHASE 2

# 60 UNITS OF AFFORDABLE LUXURY APARTMENT HOMES

# NOVEMBER 29, 2014

#### Table of Contents

- I. Executive Summary
  II. Scoring Criteria i-iv
- III. TRT Financial Position
- IV. Projections
- V. Tierra Realty Trust, LLC Entity Information
- VI. Deed/Site Control/Land Appraisal
- VII. No Default Certification
- VIII. Campaign Contribution and NM Bidder Forms

#### I. Executive Summary

Tierra Realty Trust, LLC ("TRT") is pleased to respond to the City of Hobbs' ("City) need for the development and construction of **Essential Workforce Low to Moderate Income Rent Restricted** Housing.

TRT, founded in 1997 by Stephen G. Crozier, is a vertically integrated real estate operating company with extensive experience in the development, construction and long term ownership and management of apartment home communities throughout New Mexico. TRT is a long-term owner and operator of the communities it develops. TRT sister companies are Tierra Realty Services, LLC ("TRS") and Century Communities II, LLC ("CCII"). TRS provides professional property management services and CCII provides construction services for TRT's growing property portfolio.

TRT is interested in only creating communities that are architecturally significant, sustainable and of the highest quality.

TRT is proposing Playa Escondida ("Playa") PHASE 2, 60 units of affordable luxury apartment homes located on a vacant 4 acre site owned by TRT located at the southwest corner of Yeso and Jefferson Streets at a density of 16 units/acre. 100% of the units will be set-aside for households earning 60% or less of the area's gross median income ("AGMI"). The unit mix shall be 6 one bed one bath units, 48 two bed one bath units and 6 three bed 1.75 bath units. The community will also offer a Community Building to include common laundry, fitness and computer room, leasing office and great room. Playa will also provide community gardens and playground areas for its residents. The total conditioned square feet of Playa is 61,660 sf. Playa will be restricted as a low to moderate income community for a minimum period of 45 years.

As with all TRT communities, Playa will be a very green extremely energy efficient community. Playa is targeting LEED Platinum.

Playa's landscaping will be xeriscaped and use only drought tolerant plantings.

Playa will provide on-site 24 hour professional property management services provided by TRS a wholly owned subsidiary of TRT.

- Total development costs for Playa are estimated at \$12,485,000. Permanent Sources of funding for Playa are proposed to be as follows:
- i. 9% Housing Tax Credit "HTC") Equity of \$9,600,000
- ii. Permanent Loan of \$1,560,000
- iii, HOME Funds of \$400,000
- v. City of Hobbs Gap Funding of \$1,285,000

The City's contribution rate of return is 1,132% based on the formula provided in the City's 2015 LIHTC Local Contribution Policy. Playa's estimated development timeline is as follows:

- i. Submit Funding of 9% HTC Application to New Mexico Mortgage Finance Authority ("NMMFA") by 2/2/15
- ii. Receive 9% HTC Funding Reservation from NMMFA by 5/31/15
- iii. Close Funding and Commence Construction by 5/31/16
- iv. Construction Completion by 5/31/17
- v. Stabilized Occupancy/Permanent Loan closing by 12/31/2017

#### II. Scoring Criteria

i. Scoring Criteria - TRT has recently completed in 2011 La Pradera, a 60-unit 100% affordable LEED Platinum apartment home community located at the southeast corner of Del Paso and Glorietta Streets in Hobbs, NM. La Pradera was constructed by CCII, is managed by TRS and owned by TRT. La Pradera was completed on time and on budget and constructed in accordance with the Hobbs' building codes and all of Hobbs' development regulations and policies. La Pradera was financed with essentially the same sources of funds as proposed for Playa with the exception of no deferred developer fee.

La Pradera is an example of TRT's strong development experience, technical expertise and financial capacity to develop a community that is architecturally significant, sustainable and of the highest quality.

Since 1997, TRT has completed 14 other similarly funded affordable, market and mixed income housing communities throughout New Mexico as follows:

Tierra Montosa, Taos, NM: 44 Apartment Units of Housing Tax Credit/1997 Tax Credit Award La Tierra Apartment Homes, Ruidoso, NM: 60 Units of Housing Tax Credit/1997 Tax Credit Award Loma Parda Courtyard Homes, Taos, NM: 60 Units of Housing Tax Credit/1999 Tax Credit Award Eagle View Plaza, Picuris Pueblo: 16 Units of Housing Tax Credit/1999 Tax Credit Award Ladera Apartment Homes, Ruidoso Downs, NM: 60 Units of Housing Tax Credit/2000 Tax Credit Reservation

Walnut Street Courtyard Homes, Clayton, NM: 25 Units of Housing Tax Credit/2000 Tax Credit Reservation

Azotea Senior Apartment Homes, Alamogordo, NM: 60 Units of Housing Tax Credit/2004 Tax Credit Award

Cottonwood Commons, Alamogordo, NM: 60 Units of Housing Tax Credit/2005 Tax Credit Award El Cerrito, Taos, NM: 60 Units of Housing Tax Credit/2005 Tax Credit Award

Taos Live/Work:Off the Grid Live/Work Housing/Completed 2006

Wilshire Gardens, Roswell, NM: 90 Units of Housing Tax Credit/2006 Tax Credit Award

Lolomas, Clovis, NM: 55 Units of Housing Tax Credit/2007 Tax Credit Award

La Pradera, Hobbs, NM: 60 Units of Housing Tax Credit/2009 Tax Credit Award

Hotel Clovis Lofts: 60 Units of Housing Tax Credit/2010 Tax Credit Award

Taos Haus +6: 31 units of Housing Tax credits/2012 Tax Credit Award-Under Construction Andausia: 60 units of Housing Credits/2013 Tax Credit Award-In Planning

TRT has also received numerous design awards for its communities as follows:

Providence Preservation Society - 1990 Restoration of the Year Award- Armory District-Providence, RI

NMMFA 2002 Design Excellence Award – Eagle View Plaza – Picuris Pueblo, NM

NMMFA 2001 HTC Design Competition Award-P'oh'kay Village-San Juan Pueblo, NM

NMMFA 2003 HTC Design Competition Award-Ladera Apartment Homes-Ruidoso Downs, NM

NMMFA 2003 HTC Design Competition Award-Walnut Street Courts, Clayton, NM

NM Apartment Association- 2003 Senior Housing Design Excellence Award- Loma Parda -- Taos, NM

NMMFA 2004 HTC Design Competition Award-Azotea Senior Apartment Homes- Alamogordo, NM

NMMFA 2005 HTC Design Competition Award-Cottonwood Commons- Alamogordo, NM

NMMFA 2005 HTC Design Competition Award-El Cerrito- Taos, NM

NMMFA 2006 HTC Design Competition Award-Wilshire Gardens- Roswell, NM

NMMFA 2009 HTC Design Competition Award-La Pradera-Hobbs, NM

NMMFA 2010 HTC Design Competition Award-Playa Escondida- Hobbs, NM

NMMFA 2011 HTC Design Competition Award-Playa Escondida- Hobbs, NM

Lolomas, Clovis, NM-2010 RADA Residential Architect Magazine-Affordable Merit of the Year Award

La Pradera, Hobbs, NM- 2012 Charles L. Edison Tax Credit Excellence Award

Hotel Clovis Lofts, Clovis, NM- 2013 Charles L. Edison Tax Credit Excellence Award

#### Project Readiness

As stated in the executive summary above TRT owns debt-free the 4 acre site on which Playa is proposed. Upon the City awarding the RFP to TRT, TRT could proceed immediately with the development process and securing financing. TRT has completed basic design development of Playa as demonstrated by the following architectural submittals consisting of a site plan, elevations and perspectives.

#### **Community Services**

As with most of TRT communities, TRT provides supportive services to its residents. TRT is proposing the following services to the residents of Playa:

1. Community Gardens and gardening seminars provided Lea County Master Gardeners.

2. Quarterly Financial Literacy and Job Seeking Training

3. Health Screening

#### Infrastructure Needs

Due to the infill nature of Playa's proposed site off-site site infrastructure needs are anticipated as being minimal to none.

2014 PLAYA ESCONDIDA trust - RMKM

Architect : RMKM Architecture 400 Gold Avenue SW . Studio 1100 Albuquerque, NM 87102 p: 505.243.5858 f : 505.243.5858

Developer : Tierra Realty Trust 440 Galisteo Street Santa Fe, New Mexico 87501 p: 505.554.1486 f: 505.819.5849



2014 PLAYA ESCONDIDA Trust - RMKM 120 : total number of dwelling units
8 : total number of ADA dwelling units
217 : total on-site parking spaces
11 : total on-site ADA parking spaces PROJECT SUMMARY lot size : 7.99 Acres NDEL PASO STREET 100-1-100  $\Box$  $\sim \phi_{\rm s}$ ŝ Q. . 14 Ø 4 AT FOR MALE AND A CONTRACT OF MALE AND A CONT 学で Ì State. RESIDENTIAL DWELLING UNITS 3 Bedroom : 750 Gross SF 1 Bedroom : 425 Gross SF 2 Bedroom : 575 Gross SF Min. Unit Size Requirements Phase Type 1.1 : Type 2.1 : Type 2.2 : Type 3.1 : Sizes Provided 11.31 THE SUCK -144 785 Gross SF 995 Gross SF 995 Gross SF 1210 Gross SF Type 1.1A: 840 Gross SF Type 2.1A: 1155 Gross SF Type 3.1A : 1420 Gross SF đ and the second 4 Sector Sector 1200 SUSTAINABILITY GOAL LEED for Homes - Platinum FEMA map showing the NE corner of the project site in zone 'AO' - 100 yr focoptain. <u>.</u>]] 見見 City of Death 300029 d Breat Value and and a second -11 Þ 

PROJECT INFORMATION


2014 PLAYA ESCONDIDA	The energy economy has supported the growth of Hobbs' workforce. Reciprocally, the workforce's failent and competency is poleed to fuel current and future development efforts in the energy oconomy. Hobbs' workers need housing that will work as hard as they do and else provide a comfortable respite from a day's tail.	Find by setting a study of the product and the back to access the plottiful vestor. Subsetting a study of the plottiful vestor. Setting and agriculture are two industries that demand real human-power and the year-round tail of workers, even in the most externe of weather conditions. Along with the workforce, a distinct character has grown in thebbs - one reflective of its westorn frontier roots, homesteader beginnings, and the entrepresental split surrounding oil.	The land in and around Habbs is key to undestanding the growth of the city and character of place. The Lane Estonetic and Ogliab aquifer are Hobbs' very received for being. The Lane Estacedo is one of the largest mease on the continent, stretching across eastern New Mooico and Northwestern Texcs. But millions of years ago, it was submerged. As the see above the Lane Estacedo evaporated, marke life docuyed, its layors comprising a vest oil field. Oil test boats of Hobbs's economy for most ten 8 econders.	Hobes population : 43,405 (2011)	Jee, Teo, Mar Are, Mar, And, Ang, Ceo, Ceo, New Dea, Annual Aneropo Hon Temporeure (M 2014) Enc. (M 2014) And Ceo, Ceo, New Dea, Annual Aneropo Leve Temporeure (M 2014) Enc. (M 2014) Annual And Ceo, Annual Aneropo Procession (N 2014) Enc. (M 2014) Annual Annual Annual Annual Annual Annual Annual Annual Aneropo Procession (N 2014) Enc. (M 2014) Annual	like much of eastern New Mexico. St like much of eastern New Mexico. St fation, consisting mostly of light tain a petween fimph to 20mph are pres months. Wind direction is highly varit ut the year.	EXISTING SITE AND CONTEXT
DA TUST - RIMKN						OITY SITE	
A-02						TEXTURAL CONTEXT	

I JANUARY 29 III INTERNAL CONTRELIENCE IN ARCHITECTURE II

•

r

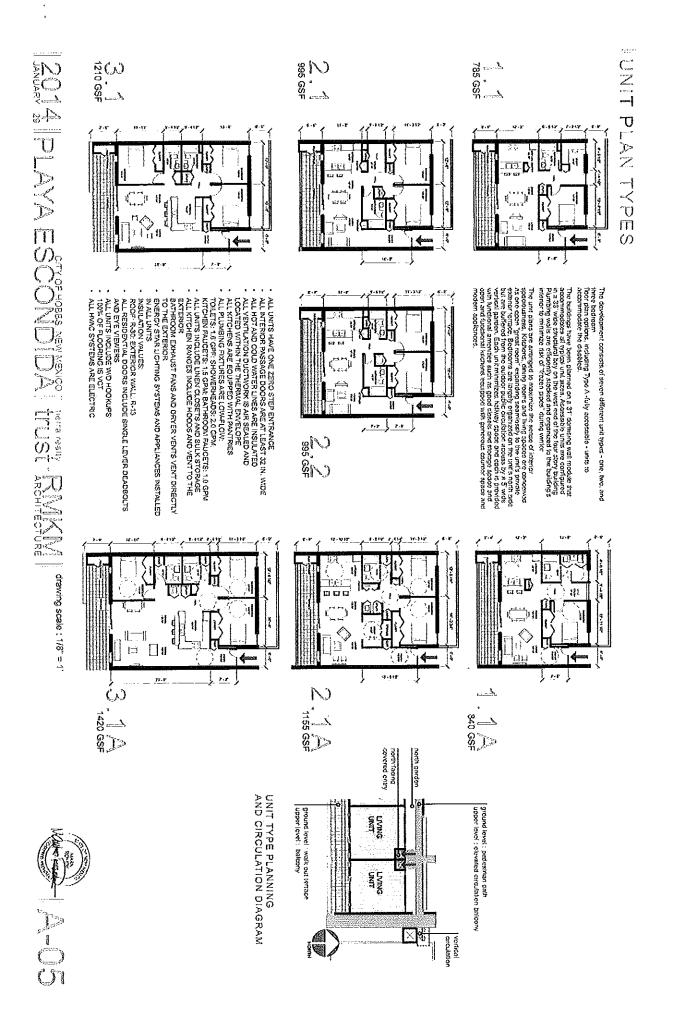
;





2014 PLAYA ESCONDIDA Trust - RMKW Istricture International Articles - RMKW International Articles - RMKW International Articles - RMKW	UNIT TYPES LEGEND       DUILDING INFORMATION SCHEDULE         1.1       1.8ed, 1.8eth         2.1       2.8ed, 1.8eth       Baith       Duilding Reference       1.1       2.1       2.2       3.1       1.1.4       2.1.5       Bath       Building Reference       1.1       2.1       2.2       3.1       1.1.4       2.1.5       Bath       Building Reference       1.1       2.1       2.2       3.1       1.1.4       2.1.4       3.1.4       3.1.4       2.6ed, 1.8eth       Building 2       5       2.0       6       5       1       2       1       4.0       20.750       10.395       2       22.76       4       4.5       4         3.1A       3.6ed, 1.75       Bath ADA       5       20       6       5       1       2       1       40       40.870       11.314       4       4.5       4       4.5       4       4.5       4       4.5       4       4.5       4       4.5       4       4.5       4       4.5       4       4.5       4       4.5       4       4.5       4       4.5       4       4.5       4       4.5       4       4.5       4       4.5       4       4	Paperten Paperten Paperten Hunder	SITE PLAN
	FINISH FLOOR ELEVATIONS	N. Jefferson	

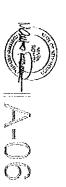
.




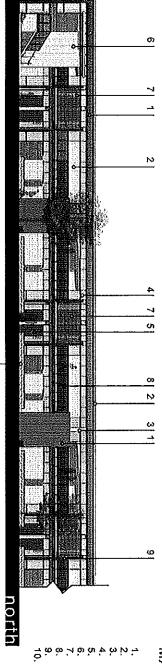
AVYNUS- SCONDIDA FURST-RAVISION - SCONDIDA FURST-RAVISION drawing scale ; 1/8" = ;

•

¥







Metal Cladding - Natural Patina
 Metal Cladding - Clear Finish and/or Stucco
 Colored Stucco Finish System
 High Efficiency Insulated Window System
 High Efficiency Insulated Glass Door System
 Cast-in-Place Concrete
 Perforated Metal Screening
 Steel Cable Guardrail System
 Structural Metal Framing
 Natural Rock Gablon Wall

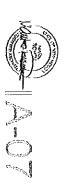
10

# MATERIALS

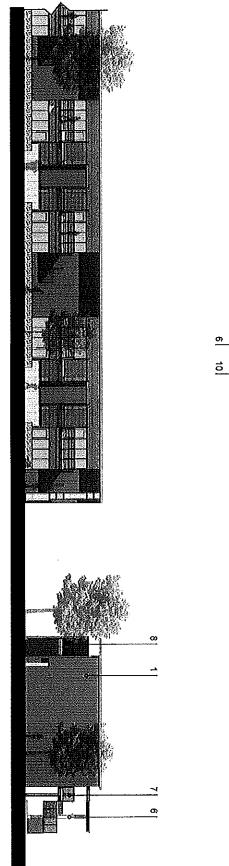
ELEVATIONS - BUILDING 1

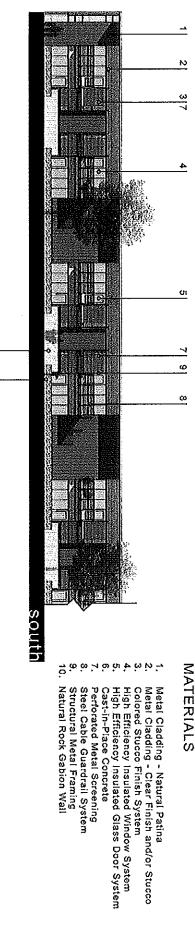
••••••

.

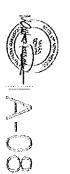



east

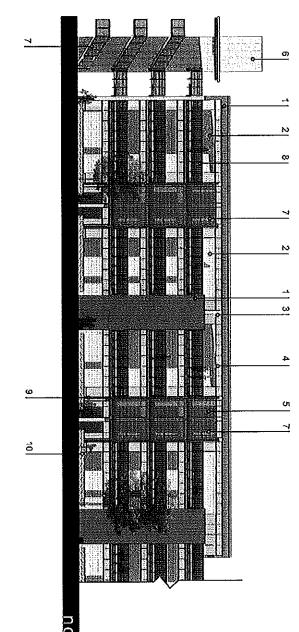




····· ELEVATIONS - BUILDING 1







# MATERIALS

- Metal Cladding Natural Patina
   Metal Cladding Ciear Finish and/or Stucco
   Colored Stucco Finish System
   High Efficiency Insulated Window System
   High Efficiency Insulated Glass Door System
   Cast-in-Place Concrete
   Perforated Metal Screening
   Steel Cable Guardrail System
   Structural Metal Framing
   Natural Rock Gablon Wall
- north - 48 4 8 8 F 8 9 F

4

ω

<del>م</del>

\_

ω

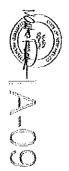
ø

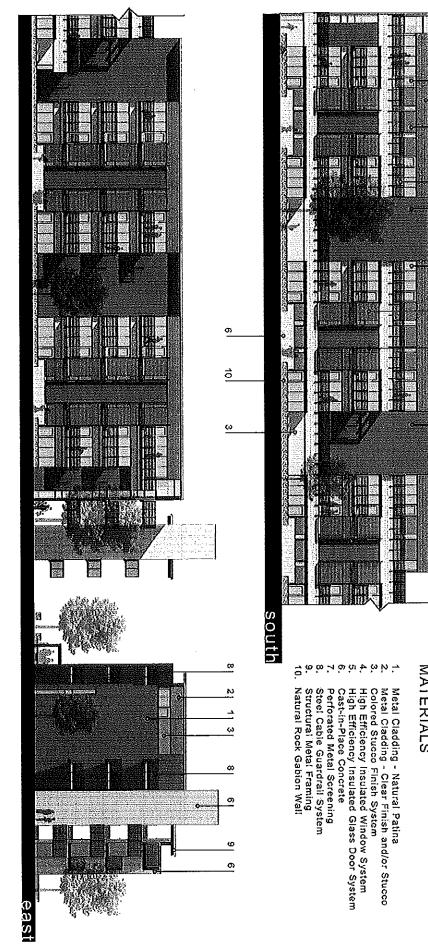
10

;:

i i west







m MONTIONS ī BUILDING N

01

N

ω

¢

-

4


7

φ

-.

MATERIALS

ELECTOR 2




COMMUNITY BUILDING + DAYCARE TACILITY

......

21

-----ANUARY 20 PLAYA ESCONDIDA [1977 - 3011/2 - RMKN] drawing scale : 1/8" = 1" - site section

`.




			יישה אות איז בישריקע שורי איז זיז זוו גיר יואר ויישן איז איז דער גער און איז איז איז איז איז איז איז איז איז א ראש אות אות בשריקע או				1. Annalysis	THE WORLD'S A LIAN STREET	INTERPRETATION	A CONTRACTOR OF A CONTRACT		A STATE OF A
					A DANK A ALVER		1000				1	
	ALL VINING	Chic	ALMAN AND ALMAN AND AND AND AND AND AND AND AND AND A	Star (A)	TChartenada	COMMIN (MARK)	adicition from	Interaction entraction	SANKEL MORTHLES	ANSHE	PROVIDE	ADDRESS WATER ALL ALL ALL ALL ALL ALL ALL ALL ALL AL
	MUNNUN		MUNICAL PROPERTY AND	UALWALING .	AVSTRAN.		1 1 1 1 1 1 1 1 1 1 1 1 1 1 1 1 1 1 1	12 14 14 14	INTI RAM THE THOU AS DOAN		TEC	
and "Party methy number of an and an and the	NOT A DATE OF A DATE OF		wilding the states	Cultimeter State	_	1047 かんてきたんち コッキーン	ALL ADDRESS AND A	- Think	INAC	1933	LOSS CHANNELLINGS	COMPANY IN THE PARTY ALEMANNESS
and the Orning of the Orning of the State	- MATATUM	A DATING HAT IN AL	WATCH CLAMP & Excerns	WINT OF THE	L	IND POWAL STADIA	2010	A STREET WITH A	INVESTIGATION AND AND AND AND AND AND AND AND AND AN		12	COMPANY AND ADDRESS OF A COMPANY
11. Accustical Insulation			MAN	PRINTER NTJ 4.	_	Just need at het conders	NUL VIALITY VIAL	NUL VERVIEW	IN ALCOME.	ALVINGHAM	TALAN .	LUNITE LA HEAL SHOW
124 m GLANBLET IN SOURCESS	MU APPLICATION	ATTACK ALLAND AND	MANTHURSON HORSEN CONTRACTOR IN VIOL	CIPHTAN .	KITADAN	TLANUSCRIPTING AND AN	101 THE 101	MINU	A BANK RANK			DAL- DAL
	ALVIN .	Control of the		Physical Physics	A IN UNITABLE AND ADDRESS	and the second se		Shutter Hits		- UNIDER AND ADDRESS	5-4 13L/1-1	Party since many with the second
							VALUE	1 North		-		
8. Open Cable Railing	1907.	Test in the second second	ACLE.	And Visitian Visitian	COMPARIAL DE LA CARACINA DE LA CARACINACINA DE LA CARACINA DE LA CARACINA DE LA CARACINA DE LA C	A REPORT OF CALLARY A VARIANT AND	ALC: NOT A	TAN.	1511 N. A. Y.			THE REPORT OF TH
/ Metai Faccia	dilia.	P. BEALL	VIET ADXX	And Party Assoc		APPENDED AND ADDRESS OF A DESCRIPTION OF A A DESCRIPTION OF A DESCRIPTION		ACC INVESTIGATION	I ADDRESS HOLE I	and through	đ	DENENTRY NUMBER AND A DESCRIPTION
	VARIAN STREET	ADDAVIDA UD	<b>CANTY COUNTRALISTS</b>	ATAV LAND AND	ŧ.,	THAT I STUTE THE ATH ATH MANY . NOT ATH & AGE	THEY IT AND A	╉	AN ART AND	i liveritte	ī	LONGING TO MEAN LINE KALLIN
6: Gynsum Concepte Floor Underlayment	-14/14	UNIANI REA	CONTRACT, STATELLA	1 The restory	-	here sty must be write a strate the state of the		4.	I ATCHEN IN ANY			ALCONTANT -
5. Wood Joists - Open Web-	wijir.	THOSE ARE COMPANY	Artiol	were a			2	∔		North Con	TATME	DIVINITY NEEDS HARE
4. The moves in the second sec	ADD N DOLLARS ADD	MOTAL PLANE	PROPERTY OF A DESCRIPTION OF A DESCRIPTI	THE REPORT OF	NIGHT	ようぶんごおいて かたい ししろいたち、よ	IDA UTUR	Property Managers	DALIA RANKA			
A Distant Children and Income Income Million And	7147	ALL DATE OF THE OWNER	A NUMBER OF STREET	Tativity of	I NOTA	ATTAC CALIFY, DALLY,	142211-222	Part No.	TRACK PLANDWARD WATER CLASS T			CONTRACT SERVICES
(R-38 or botter)	A 10 March 1	an ant Are & And L	AUTOR PETRY GAMMER AND THE	10		VICTAL NOTHING	HALSON TAN	structure.	In Juli Charlothard Standarth	and the second se		
OF CITY RESTOCATED CHORED	with w	which we have	MANY PARTY	A PLAN IN A PLAN		Testification and the last			177112104			
	ALCOUNTY M	MILLAN	NUMBER OF STREET STREET	Del INIVO	UTTAL DOWN	METAL BREAKING   GIRTHERS	A CONCOMP	r-controlar	DESCRIPTION OF THE OWNER OF THE OWNER			
(R-21 or better)			*********	THE LOCK	I WITH INTER	NUMBER OF THE PARTY NUMBER	ALC: NOT ALC	NUME AND READED.	IN STATES.			
Annametik Ansterichting Linder	WOOD ALL N	INDUTINA ANTINUM	ADDRAVED IN MIRESTRATING ADDRA	THE PARTY PARTY	E	SAN NET		CALINGAALVAL				ABAT
which Davismann Invitation	STANDARK .	NOLALI	STARS TRUNK	WHIT ARE REALING.	PRENEWARK AND	MILLING THE ADDRESS TO	aller.	TOCHMONEN	DENERANITOR	NOTAMURAKED	WH WELL'AND	ARA D
2; Wood Framing	CARLES .	MUTERIA	ALVER COMPANY AND	VIDUNIN	Ł	CVERTURY.			CUMPANENTS	111/1 11/1 11/1	Mar And K Man	CARACT MANAGEMENTS
(Perined Lineshings ( Inter Stitte L (Perine)	They FLAN YOU	Thirvistade Lun	THE REPORT OF	A BULK	CONTRACTOR NO.	( South AND IN SOU	and the second second second	A de la companya de la	MILLING AUGOLIGICOD	140	No. No. No. No.	NDLI 11.AL 3.0
		CITLA.	NETLANT	A CONTOR	A TANKI	KIN KIN MAKY			THEY IN ATTACK I AND AND AND	ALCONOMIC DESCRIPTION		All Street of Mile I Incar Contine
1. Metal Cladding		Provide interval		-UNIDER	The states of th	ATTACK A ANALYS	(MIN)	CUMUN				
	ALVEN	WI.	CORLINATION LINE	AND ALCONDON TO A	A MUNICIAN	NUM III NANKINININTAT		19	CONCILITY AVEC	100		
		And here a factor of the A	ANTI- MENGE AGAIN TANK TANK	New I	MCANINA.	STRUCT N CALIFULTS	4LIMADIN	And Your Street	A PANARA IN MULT	This Year		include the second se
MATERIALN		ALTIN LINE IN			(CONTROL )		CUNVINTING.	CONVERSIONAL	CUNCHERD TRAPSATIONS	- 1144	1.100 Land	
	4117 AMR 10 AM				MCYCLTD Program		A NAME OF A DAY OF A DAY	The second s	A CONTRACT OF A			
	ALL STATE	difference interesting	and the first first first first a		N+PANH:	PERINA WALL STALL TING	ALC: NOT THE REAL PROPERTY OF	24		NOT APPLICATION OF	1	ADM MANDRING DAING AN ANG
				ANALY .				1				
	WINTER.	IN TRUCK DRIVE	AN PRICE AND ADDR	CINCLES IN THE	C.L. Marka	the start of the s	PLANTA WITH T	1111	ALL TRUE IS THE TAX		+	
	File and the second second	VANDAR AT A STATE		Throad or Throad	ACCESS TO BE		ACTODUM NO	SAMPATTURES.	in s	PILINE PILINE		(II)

] [

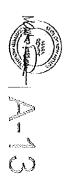
WALL SECTIONS

န္နဲ့ လ






PERSPECTIVES




central commons




PERSPECTIVES

2014 |PLAYA ESCONDIDA || trust - RMKM ||

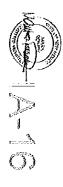



PERSPECTIVES



2014 || PLAYA ESCONDIDA || trust - RMKM ||

·---





PERSPECTIVES

ii. Scoring Criteria - As stated above, TRT has completed 14 other similarly funded affordable, market and mixed income housing communities throughout New Mexico.

All communities were developed on-time and on-budget and all our performing above initial proforma projections.

Stephen G. Crozier, founder and CEO of TRT, has developed over 4,000 apartment units in various parts of the US. The following is Stephen G. Crozier's curriculum vitae:

## Resume of Experience Tierra Realty Trust/ <u>Stephen G. Crozier</u>

Stephen G. Crozier has 25 years of real estate development, acquisition and asset management experience and is President and Founder of Tierra Realty Trust. Crozier has been responsible for the planning and development of over 4,000 housing units in various parts of the country.

Tierra Realty Trust(TRT) located in Taos, New Mexico, is a real estate development and investment company focusing on the development, opportunistic acquisition and long-term ownership and asset management of TRT's affordable and mixed-income multifamily communities in rural and select urban infill markets throughout the State of New Mexico.

It is Crozier's philosophy that the built environment where people live, work, shop and recreate has a significant and underlying impact on one's quality of life and psyche. Crozier believes through the use of good architecture, sensitive land planning, and sustainable building practices the built environment will enhance a community, a neighborhood, a streetscape and even the individual. If one has the opportunity to create or redevelop the built environment then one has the responsibility to utilize these fundamental building elements.

Prior to the formation of Tierra Realty Trust, Crozier was a Development Manager for Security Capital Pacific Trust located in Santa Fe, NM. Security Capital Pacific Trust is one of the country's preeminent real estate investment trusts focusing on the development and acquisition of multifamily communities in the Southwest, Pacific Northwest and California. Crozier was responsible for the development, acquisition and long-term property performance of multifamily projects in Albuquerque, NM, Santa Fe, NM, Reno, NV and the San Francisco Bay Area. In addition, Crozier was responsible for the construction management of Homestead Village corporate affordable housing in Austin, TX and Houston, TX.

Prior thereto, while attending Columbia University's Masters Program in Real Estate Finance, Crozier was an Associate with Related Capital Company. Related Capital Company, now Centerline, is one of the country's leading syndicator and developer of Housing Tax Credit communities.

Crozier is also a founding member of the Great Plains Restoration Council (GPRC). A non-profit organization devoted to restoring the ecological health of a significant portion of the North American Great Plains ecosystem. To learn more, visit GPRC's web page at www.gprc.org.

<u>Education</u> BA Economics BA Business Management	Brown University - 1987
MS Real Estate Finance	Columbia University - 1994

## Professional Affiliations

NMAA Member ULI Member Tierra Realty Trust Stephen G. Crozler

#### COMPLETED DEVELOPMENTS

#### Housing

Tierra Montosa, Taos, NM: 44 Apartment Units of Housing Tax Credit/1997 Tax Credit Award La Tierra Apartment Homes, Ruidoso, NM: 60 Units of Housing Tax Credit/1997 Tax Credit Award Loma Parda Courtyard Homes, Taos, NM: 60 Units of Housing Tax Credit/1999 Tax Credit Award Eagle View Plaza, Picuris Pueblo: 16 Units of Housing Tax Credit/1999 Tax Credit Award Ladera Apartment Homes, Ruidoso Downs, NM: 60 Units of Housing Tax Credit/2000 Tax Credit Reservation

Walnut Street Courtyard Homes, Clayton, NM: 25 Units of Housing Tax Credit/2000 Tax Credit Reservation

Azotea Senior Apartment Homes, Alamogordo, NM: 60 Units of Housing Tax Credit/2004 Tax Credit Award

Cottonwood Commons, Alamogordo, NM: 60 Units of Housing Tax Credit/2005 Tax Credit Award El Cerrito, Taos, NM: 60 Units of Housing Tax Credit/2005 Tax Credit Award Wilshire Gardens, Roswell, NM: 90 Units of Housing Tax Credit/2006 Tax Credit Award Lolomas, Clovis, NM: 55 Units of Housing Tax Credit/2007 Tax Credit Award La Pradera, Hobbs, NM: 60 Units of Housing Tax Credit/2009 Tax Credit Award Hotel Clovis Lofts: 60 Units of Housing Tax Credit/2010 Tax Credit Award

The Meadows, Santa Fe, NM: 296 Units Multifamily Moderate Income Vistas at Seven Bar, Albuquerque, NM: Phase I 364 Units Multifamily Moderate Income Vista Ridge Apartments, Reno, NV: 464 Units Multifamily Moderate Income The Foothills, Santa Fe, NM: 414 Units Multifamily Moderate Income- Zoning Approvals Only Villas at Santa Rita, Dublin, CA: 324 Units Multifamily Middle Income- In Planning Process Hacienda Park, Pleasanton, CA: 520 Units Multifamily Middle Income- In Planning Process

Homestead Village, Austin, TX: 112 Units of Corporate Affordable Housing Homestead Village, Austin, TX: 96 Units of Corporate Affordable Housing Homestead Village, Austin, TX: 96 Units of Corporate Affordable Housing Homestead Village, Houston, TX: 112 Units of Corporate Affordable Housing

### **UNDER CONSTRUCTION**

#### Housing

Taos Haus +6, 30 Units of Housing Tax Credit/2012 Tax Credit Award

## **AWARDS**

Providence Preservation Society – 1990 Restoration of the Year Award- Armory District-Providence, RI

NMMFA 2002 Design Excellence Award – Eagle View Plaza – Picuris Pueblo, NM NMMFA 2001 HTC Design Competition Award-P'oh'kay Village-San Juan Pueblo, NM NMMFA 2003 HTC Design Competition Award-Ladera Apartment Homes-Ruidoso Downs, NM NMMFA 2003 HTC Design Competition Award-Walnut Street Courts, Clayton, NM NM Apartment Association- 2003 Senior Housing Design Excellence Award-Loma Parda – Taos, NM

NMMFA 2004 HTC Design Competition Award-Azotea Senior Apartment Homes- Alamogordo, NM

NMMFA 2005 HTC Design Competition Award-Cottonwood Commons- Alamogordo, NM NMMFA 2005 HTC Design Competition Award-El Cerrito- Taos, NM

NMMFA 2006 HTC Design Competition Award-Wilshire Gardens- Roswell, NM

NMMFA 2009 HTC Design Competition Award-La Pradera-Hobbs, NM

NMMFA 2010 HTC Design Competition Award-Playa Escondida- Hobbs, NM

NMMFA 2011 HTC Design Competition Award-Playa Escondida- Hobbs, NM

iii. Scoring Criteria - As stated above, TRT has completed 14 other similarly funded affordable, market and mixed income housing communities throughout New Mexico. All communities were developed on-time and on-budget and all our performing above initial proforma projections. TRT is a long term owner and has no interest in selling its portfolio of properties. With this business plan in mind, TRT carefully designs its communities to age gracefully over time or in other words TRT chooses exterior and interior materials and finishes that do not require any long term maintenance. In addition, TRS is the property management company of all of TRT's properties. TRS is a wholly owned subsidiary of TRT. TRS resume is as follows:

TIERRA REALTY SERVICES, LLC

440 galisteo street sonta fe, nm 87501 505,428,0190 505,428,0191 f

# Tierra Realty Services, LLC

### Lead Social Service Provider Organization

## Overview

A wholly owned-subsidiary of Tierra Realty Trust, LLC ("TRT"), Tierra Realty Services, LLC ("TRS"), is a full service property management firm focusing on the on-site property management and overall asset management of TRT's affordable and mixed-income multifamily communities in the State of New Mexico. TRS is chartered with meeting all of TRT Community Property NMMFA Social Service Programs, NMMFA LURA and NMMFA/Federal Section 42 Regulations.

TRS currently provides 24 hour property management services to the following properties:

Tierra Montosa, Taos, NM: 44 Apartment Units/Housing Tax Credit/1997 Tax Credit Award La Tierra Apartment Homes, Ruidoso, NM: 60 Units/Housing Tax Credit/1997 Tax Credit Award Loma Parda Courtyard Homes, Taos, NM: 60 Units/Housing Tax Credit/1999 Tax Credit Award Ladera Apartment Homes, Ruidoso Downs, NM: 60 Units/Housing Tax Credit/2000 Tax Credit Award Azotea, Alamogordo, NM: 60 Units/Housing Tax Credit/2004 Tax Credit Award Cottonwood Commons, Alamogordo, NM: 60 Units/Housing Tax Credit/2005 Tax Credit Award El Cerrito, Taos, NM: 56 Units/Housing Tax Credit/2005 Tax Credit Award Wilshire Gardens, Roswell, NM: 90 Units/Housing Tax Credit/2005 Tax Credit Award Lolomas, Clovis, NM: 55 Units/Housing Tax Credit/2007 Award La Pradera, Hobbs, NM: 60 Units/ Housing Tax Credit/2009 Award

Each property offers 24 hour professional property management services provided by on-site experienced and certified Community Managers and Maintenance Technicians. The property personnel are supported by TRS's corporate office located in Taos, NM employing five (5) full time professionals dedicated to providing the best possible living and working experience for all of TRS employees and residents.

### Key Personnel

Stephen G. Crozier:	Founder and Chief Executive Officer
Melissa Babcock:	Regional Social Service Coordinator Regional Compliance Manager
Melissa Webber:	Director of Accounting
Rex Goodin:	Regional Maintenance Supervisor
Christopher D. Crozier:	Research and Development/Project Manager

## Social Service Experience

Since 1998, Tierra Realty has been delivering exceptional social living experiences for its residents throughout New Mexico from Taos to Alamogordo. With a combined real estate and property management experience of key personnel of over 50 years, Tierra Realty's management depth provides a highly coordinated and meaningful Social Service program to its residents. Tierra Realty has been involved in providing numerous social service programs at its properties as follows:

#### Programs

Community Gardens and Harvesting Fruit Orchards and Harvesting Farmers' Markets Resident Sustainability Education Master Gardeners Educational Seminars Financial, Job and Computer Literacy Training Meals on Wheels Art Education and Art Exhibits Thanksgiving Turkey Giveaways On-site Healthcare Education and Awareness

#### **Partnership Agencies**

Community Against Violence, Taos, NM COPE, Alamogordo, NM Los Ancianos, Taos, NM Meals on Wheels Regions VI Housing Authority, Roswell, NM Taos County Housing Authority, Taos, NM Master Gardeners of NM Positive Energy, Santa Fe, NM Alamogordo Senior Center, Alamogordo, NM Joy Center, Roswell, NM City of Clovis Older Adults Center, Clovis, NM -Interim Healthcare of New Mexico Ruidoso Senior Center, Ruidoso, Nm Ruidoso Downs Senior Center, Ruidoso Downs, NM Recycle Taos, Taos, NM Clovis Housing and Redevelopment Agency, Clovis, NM Golden Spread Rural Frontier Coalition Taos Center for the Arts, Taos, NM Neighborhood Housing Services, Santa Fe, NM Cradles and Crayons Daycare of NM

#### **Professional Affiliations**

Member of Apartment Association on NM ULI Member

Section	
IVProjections	

PLAYA ESCONDIDA 9% HTC 60 UNITS-PHASE II SOURCES AND USES OF FUNDS

•

	Land/building acquisition Cost Certifications/Audit
	uses of funds
12,845,000	TOTAL SOURCES OF FUNDS
1,285,000	City
0	Developer Note
0	NMSBTC
400,000	HOME Funds
1,560,000	<ul> <li>Permanent Loan</li> </ul>
9,600,000	LP HTC Contribution
	SOURCES OF FUNDS

1,285,000 12,845,000 10,00%

BASIS ADJUSTMENTS 30% Bonus/Hard to Develop Percentage Market Rate TOTAL ADJUSTMENTS	TOTALS	Total	Paid	Deferred	Developer Fee		HTC Fees	Operating Reserves	Perm, Loan Fees Fees/Escrows	Construction Loan Fees	Construction Interest	Bonding	Bullding Permit Fees	Sewer/Water Tap Fees	Community Building FF&E	Lease-up/Marketing	Reproducibles	Predevelopment Loan interest/Fees	Appraisal	Soft Cost/Recapture Contingency	Market Study	Geotechnical	Phase   Environmental	As-Bullt Survey	Boundary Survey	Engineer Inspection	Engineer	Architect Inspection	Architect	Landscaping	Owner's GL/Builder's Risk	Mard Cost Residential	HTC Legal Fee	Title Insurance/Closing & Recording	Cost Certifications/Audit	Land/building acquisition	USES OF FUNDS
0.00%	12,845,000		1.280.00	11.03% 0	1,260,000	0	76,496	163,707	75,000	150,000	295,000	87,270	0	0	15,000	15,000	2,500	7,500	7,500	٥	6,500	7,500	8,000	5,500	5,500	2,500	65,000	10,000	000,000	150,000	24,927	9,365,600	45,000	75,000	15,000	304,000	TOTAL USES
000	0		0	0		0	0	0	0	0	0	0	0	0	٥	0	0	0	0	0	0	0	0	0	0	0	0	0	0	•	0	0	0	0	0	0	ELIGIBLE 30% PV
3,591,989 0 3,591,989	11,973,297		1.260.000	0		o	0	0	a	150,000	105,000	87,270	0	0	15,000		2,500	7,500	7,500	0	6,500	7,500	8,000	5,500	5,500	2,500	65,000	10,000	100,000	150,000	24,927	9,865,600	35,000	37,500	15,000	0	ELIGIBLE 70% PV
	871.703	•		0		0	76,496	163,707	75,000	0	190,000	0	0	0	0	15,000	0	o	0	0	0	0	0	0	0	0	0	0	0	0	0	0	10,000	37,500	0	304,000	ELIGIBLE
	214,083		21.000	¢		0	1,275	2,728	1,250	2,500	4,917	1,455	Þ	0	250	250	42	125	125	0	108	125	133	92 92	92	42	1,083	167	1,667	2,500	415	164,427	750	1,250	250	5,067	TOTAL PER UNIT
							AVERAGE RENT		%age of Total Permanent Funds	%age of Eligible Basis	PABVC TEST		Perm. Lean Conversion	PIS/Construction Complete	Construction StarvLP Closing	TIMING	Lease-up Period (Mnths)	Const. Period (Mnths)	Total Heated sf-CB	Total Gross sf-Rehab	Total Gross sf-New	Size St	Site Acreage	Land Cost \$/ land sf	Building Acquistion Cost/unit	Rehab Cost/unit	Hard Cost \$/sf	%age Low Income	%age Market Rate	30% Bonus		Credit Rate 70% PV	Credit Rate 30% PV	Credit Price	Total Units	REAL ESTATE/EQUITY	ASSUMPTIONS
							\$539		NA NA	NA			12/15/2017	5/31/2017	5/31/2016		12	12	0	•	61,660	174,240	4.00	S1.74	I	,	160.00	100.00%	0.00%	yes		7.50%	3.24%	\$0.9413	50		
-								DOR Pr	DCR Primary	STABILIZ	DCR Pr	DCR Primary	CURRENT YEAR	OPERAT						Type:					Type:					Type:					Type:	DEBT	
·								DCR Primary + Secondary	imary	STABILIZED YEAR	DCR Primary + Secondary	knary	ITYEAR	OPERATING PROFORMA			Interest Rate	Amortization (Mnths)	Principal Amount	CBL		Interest Rate	Amortization (Maths) Cash Flow	Principal Amount	DEFERRED DEVELOPER FEE		Interest Rate	Amortization (Minths)	Principal Amount	HOME		Interest Rate	Amortization (Minths)	Principal Amount	Permanent Loan		
		·						1.33	1.39		1.23	1.34	•				1.00%	540	#2021			o	Cash Flow	Ð	PER FEE		0.00%	480	400,000			6.50%	360	1,560,000			

0 15,565,287 3.24% 7,50% 0 1,167,397 1,150,000 1,019,940 000 3,591,989 0 3,591,989

QUALIFIED BASIS Credit Rate Credit Amount - MIFA 2015 Allocation Cap MIFA 2015 Allocation Request

.

1 ,

•

•

,

DEBT COVERAGE RATIO Phimany Phimany+Secondiany	NET CASH FLOW	DEBT SERVICE Primary Secondary	Net operating income	Expensives Management Fee Personnel LandsContract Utitisa(VictoRower/Trash) Matice Roady Supples Mariceling Mathematica(Fuctor) Matice Roady Supples Mathematical Supples Service Entrotment Plan Replacement Plan Rohacement Plan	INCOME Toal Annual Income Other Income Gares Peterstal Income Vacanty COLLECTED GROSS INCOME		Anruai Renai Growth Annuai Expense Growth Vecancy Property Menagement Foo Replacement Reserve Unit Other Income	RENTAL ASSUMPTIONS	TOTALS	One Bad/One Bath Two Bad/Two Bath Three Bad/Two Bath					Three Bod/Two Bath		UNIT DESCRIPTION T	OPERATING PROFORMA	operating proforma	PLANA DOCUMUNA
				PA Comptianos	M EI					Market Market Market	40% Market	40%	40% 50%	50% 80%						
				T obt	1	2			60	000		- <b>10</b>	•	8.40	<u>ة</u> د (	រំំំំំំំំំំំ	NUMBER OF UNITS			
1	ł			3.88888873888558888	5,468 125 451 31 31	ER UNIT	2% 5a 3% 8a 7.50% Ind 7,500 8a	50		1,135 1,135	1,135 500	935	500 500	925 925	1,135	288	SI T			
1.34	35,484	118,323 5,000	158,787	27,581 65,000 7,500 30,000 7,500 15,000 15,000 15,000 15,000 15,000 15,000 15,000	348,058 7,500 395,568 27,690	CURRENT YEAR	sed on HUC r sed on Actual sed on Actual lustry Storidan 'A Requireme sed on Actual	STIFICATION		888	03 2002	\$405 \$487	50 5703	8697 g	5844	188	RENT			
1.39	40,683	118,323 5,000	153,988	20,271 88,355 7,357 7,357 7,428 7,428 7,428 15,914 15,914 15,914 15,914 15,914	405,410 7,825 413,245 26,927 284,218	FULL YEAR STABILIZED 2017	2% Based on HUD Hstoridal Increases 3% Based on Actual TRS Operating History 7% Based on Actual TRS Operating History 7.5% Inclustry Sourchor 300 IAFA Requirement for Family Communities 7.500 Based on Actual TRS Operating History	OF ASSUMPT		888	CS Sec	2.5	86 86	282		253	UTILITY			
1,41 1,35	43,281	118,323	166,504	20,149 71,027 8,185 5,464 7,846 7,846 7,846 16,294 16,294 16,294 16,294 16,294 16,294 16,294	414,370 2,008 422,378 29,565 392,812	2018	t History History History	NON:S		5885 5885 5885										
143	45,911	118,323 5,000	169,234	31,054 73,153 8,441 5,523 33,765 7,876 16,883 16,883 16,883 16,883 16,883 16,883	423,527 8,185 431,713 30,220 401,493	2013			388,065	800	0 //00 <sup>-1</sup> 0	4,004	29,040	27,800	8,952	6,624	ANNUAL	TOTAL		
145	40,551	118,323 5,000	171,874	31,285 73,285 8,895 34,778 34,778 34,778 17,289 14,499 14,499 14,289 17,289 17,289	432,687 8,386 441,253 30,688 410,388	2020				0.72 87.78	0.00	0.0 24	000	0.58 57			PER SP	NET		
12	51,200	118,323 5,000	174,524	22.2.45 77.2.015 8,855 8,855 8,855 8,855 8,855 8,257 8,5777 8,577 8,577 8,5777 8,5777 8,5777 8,5777 8,5777 8,5777 8,5777 8,577	442,454 8,551 0 451,005 01 570 419,435	2021														
1.50	53,858	118,223 5,000	177,181	33,022 73,042 9,224 9,224 9,224 9,224 9,224 9,224 9,224 18,449 18,449 18,449 18,449 18,449 18,449 18,449	452,232 8,740 0 460,972 32,200	2022														
1 <i>5</i> 2 1,45	56,521	118,323 5,000	179,344	34,251 9,207 9,207 9,207 9,207 19,002 19,002 19,002 19,002 19,002 19,002	402.227 6.933 471.100 32.881 430,179	2023										1	1	I		
7.48	53,190	118,323 5,000	182,513	265,349 265,349 265,349 265,349 265,349 265,349 265,349 265,349 265,349	472,442 9,131 481,572 93,710 447,802	2024										3 Bad	3 Eed 6 6 0	UNIT TYPE #0		
1.57 1.50	61,862	118,323 5,000	185,165	37,080 87,280 87,280 87,280 87,280 40,317 9,407 20,159 20,	482,583 9,552 9,552 34,455 34,455	2025									1	800		UNIT NIX SU		
1.53 1.52	64,537	118.323 5,000	167,800	38,192 89,075 10,232 41,232 41,232 41,522 14,152 14	487,554 9,539 503,082 305,217 487,877	2026										1,135	388	SP OF UNITS %		
1.61 1.55	67,211	118,323 5,000	190,534	30,232 10,553 7,129 4,2,773 4,2,773 4,2,773 4,2,773 4,2,773 4,2,773 4,2,773 4,2,773 4,2,773 4,2,773 4,2,773 4,2,774 4,2,974 4,2,974 4,2,974 4,2,974 4,2,974 4,2,974 4,2,974 4,2,974 4,2,974 4,2,974 4,2,1,2,2,2,2,2,2,2,2,3,4,2,2,3,4,2,2,3,4,2,2,3,4,2,2,3,4,2,2,3,4,2,2,3,4,2,2,3,4,2,2,3,4,2,2,3,4,2,2,3,4,2,2,3,4,2,2,3,4,2,2,2,3,4,2,2,2,2	504,462 9,749 0 514,212 36,995 479,217	2027										%00.01	10.00%	MAGE		
1.83 1.57	619,884	118.323 5,000	123,207	40,518 85,455 11,014 7,345 44,058 10,280 22,026 18,207 18,207 18,207 18,207 18,207 18,207 18,207 18,207	515,611 9,965 0 525,576 36,790 488,785	2028					1#1	1 -					[16]			
1.68 1.59	72,554	118,323 5,000	195,877	41,734 88,378 11,344 11,344 11,344 11,344 11,345 11,346 11	527,008 10,185 537,191 577,191	2029	,		80	5825	#of Units	AGMR		8		- ± {	Part Jok	ACIM		
1.83 1.91	75,219	118,323 5,000	198,542	42,588 101,268 11,865 11,865 10,506 10,506 10,506 10,506 10,506 10,506 10,506	508,032 10,410 549,063 39,434 310,623	2030				23.33% 18.33% 0.00%		WEIGHTED		100.00%	0.00%	19,33%	%.age AGMI 23.33% 50.00%	A CBLHDIAM		
1.70 1.60	77,870	118,323 5,000	201,199	44,275 104,305 12,005 12,005 12,005 48,141 11,223 24,071 20,059 24,071 24,071 24,071 24,071 24,071 24,071	550,557 10,540 581,197 581,197 581,197 581,197	2031			100.00%	50.00% 50.00%	AGMI	INCHTED AGMICALCULATION			100.00%	6 6 9 8 8 9 8 8	AGMI	OMR CALCU		
1.77	80,524	118,323 5,000	203,847	107.450 127.455 127.455 127.455 127.455 127.455 127.25 24.7555 24.7555 24.7555 24.7555 24.7555 24.7555 24.7555 24.75555 24.75555 24.755555 24.7555555555555555555555555555555555555	577,589 577,589 577,589 577,589	2032			0.00% 30.50%	14.00% 29.17% 7.23% 0.00%	WAGH	ATION		50.50%	0.00%	7.33%	14.00%	LATION		

•

•

٠

( ) ( )

7/.*//	C	CITY OF OMMISSION STAFF		. <u>.</u>
110009		MEETING DATE:	January 5, 2015	
SUBJECT: Resolution Company Extending to	n Approving a Merr he Current Franchi	norandum of Understa se Agreement with the	nding With Southwe City of Hobbs Until	estern Public Service September 30, 2016
DEPT. OF ORIGIN: DATE SUBMITTED: SUBMITTED BY:				
Agreement with the C lighting to LED. The will require Xcel to ma Xcel estimates it will t The current Franc	ity. The City has pu apgrade to LED ligh ake application with ake approximately hise Agreement will	h Xcel (Southwestern roposed to include pro nting would be a signif the Public Regulation a year and one-half to I be extended until Se anding is attached her	ovisions for Xcel to re icant energy savings Commission to see accomplish the pro- ptember 30, 2016, o	eplace the City's stree to the City. The proj k approval for a new cess.
Fiscal Impact: There is no additic		the City during the ex Reviewed By:	tension period.	
·		the City during the ex Reviewed By:	tension period. Finance Departmen	nt
There is no addition	Inderstanding	the City during the ex Reviewed By:		1.Stare
There is no addition Attachments: Memorandum of U	Inderstanding	Reviewed By:		1.Stare
There is no addition Attachments: Memorandum of U Legal Review:	Inderstanding A he Commission ap	Reviewed By:		1.Stare

# **CITY OF HOBBS**

# RESOLUTION NO. 6242

# A RESOLUTION APPROVING A MEMORANDUM OF UNDERSTANDING WITH SOUTHWESTERN PUBLIC SERVICE EXTENDING THE CURRENT FRANCHISE <u>AGREEMENT WITH THE CITY OF HOBBS UNTIL SEPTEMBER 30, 2016</u>

WHEREAS, the City of Hobbs has been in negotiations with Xcel (Southwestern Service Company) regarding their Franchise Agreement with the City; and

WHEREAS, the City of Hobbs proposes to include a provision for Xcel to replace City streetlights to LED; and

WHEREAS, the upgrade to LED lighting will be a significant energy savings to the City; and

WHEREAS, the project will require Xcel to make application to the Public Regulation Commission for approval of a new tariff and Xcel estimates that this will take approximately a year and one-half; and

WHEREAS, the current Franchise Agreement will be extended on a month-tomonth basis until September 20, 2016;

NOW, THEREFORE, BE IT RESOLVED BY THE GOVERNING BODY OF THE CITY OF HOBBS, NEW MEXICO, that the Mayor be and hereby is, authorized and directed to execute on behalf of the City of Hobbs this resolution approving the Memorandum of Understanding with Southwestern Public Service extending the current Franchise Agreement until September 30, 2016 on a month-to-month basis.

PASSED, ADOPTED AND APPROVED this 5<sup>TH</sup> day of January, 2015.

SAM D. COBB, Mayor

ATTEST:

JAN FLETCHER, City Clerk

# Memorandum of Understanding City of Hobbs, New Mexico and Southwestern Public Service Company Franchise Agreement – Ordinance 782 Dated March 30, 1989

The City of Hobbs, New Mexico ("Hobbs") and Southwestern Public Service Company ("SPS") enter into this memorandum of understanding concerning the extension of the existing Franchise Agreement ("Agreement"), Ordinance 782, dated March 30, 1989.

- 1. Hobbs and SPS agree that the Agreement is extended until September 30, 2016. Hobbs and SPS agree that the Agreement shall continue on a month-to-month basis after September 2016 until Hobbs and SPS negotiate a long-term franchise agreement.
- 2. SPS recognizes the desire of Hobbs to implement energy efficiency measures and the desire for SPS to begin a process to convert the SPS-owned municipal street lights within the city limits of Hobbs to LED lighting . SPS and Hobbs agree to discuss and evaluate the development and implementation of a detailed project plan to achieve the goal of street light conversion to LED lighting including type of lighting, costs associated, and relamping timeframe among other items. The plan may include Hobbs utilizing a portion of the collected franchise fee, on an annual basis, to pay for the cost of this conversion to LED street lighting. Realizing that this will also require SPS to make a tariff filing at the New Mexico Public Regulation Commission ("NMPRC") and to obtain the NMPRC's approval for the tariff, Hobbs and SPS agree that this plan will be completed during the month-to-month extension periods of the Agreement and is contingent on NMPRC tariff approval prior to implementation.

## AGREED TO AND ACCEPTED BY: City of Hobbs, New Mexico

Sam D. Cobb

Mayor

## AGREED TO AND ACCEPTED BY: Southwestern Public Service Company

By:

David T Hudson President and CEO

Date:

By:

Date:



# **CITY OF HOBBS**

COMMISSION STAFF SUMMARY FORM

MEETING DATE: January 5, 2015

SUBJECT: CONSIDER APPROVING RE-CLASSICIFICATION OF FUNDS TO FUND THE INSTALLATION OF ADDITIONAL SYNTHETIC TURF IN THE OUTFIELDS ON PAUL WHITE, NICHOL SHEPARD, MCNEIL AND CAMPBELL FIELDS AT COMPLEX I

DEPT. OF ORIGIN:Parks and RecreationDATE SUBMITTED:December 29, 2014SUBMITTED BY:Doug McDaniel, Director of Parks and Recreation

## Summary:

Currently, Sprinturf is in the process of installing synthetic turf on 12 baseball/softball fields and one football field at Complex I, II, III. In the original project, synthetic turf is only being installed on the infields at Paul White, Nichol Shepard, McNeil and Campbell Fields which are used for youth baseball/softball at Complex I.

It is anticipated that there will be budget funds remaining in the original project in the amount of \$206,301.55 once all work in the original project is complete. There are also change order credits in the amount of \$345,888.43 from Sprinturf which are attached.

Staff is recommending that consideration be given to approving the re-classification of funds (\$424,230) to fund the installation of additional synthetic turf in the outfields on these four youth baseball/softball fields. The playing surface on these four fields would then be completely covered with synthetic turf just as Varsity, Junior Varsity, Sanger and Baker Fields.

By installing synthetic turf on the entire fields on these four fields, it will eliminate watering, fertilizing/weed control, mowing, painting foul lines and other costs associated with the labor of maintaining the outfields. It will also provide a safe (bad hops are eliminated) and top quality playing surface for the youth softball and baseball participants.

If funding is approved, each of the 8 softball/baseball fields at Complex I & II will have playing surfaces made up entirely of synthetic turf which will result in the reduction of costs associated with maintaining natural grass fields mentioned above as well as no longer having to chalk batter's boxes and foul lines and maintain infields.

Below, is a re-cap of the cost associated with funding the installation of turf in the outfields:

Sprinturf Change Order for additional 115,630 square feet of synthet Allowance for Sand: Contingency:	\$ 65,020 \$ 82,750
GRT on above three (3) items: Total	<u>\$ 62,276</u> \$976,419
	\$970,419
Budget funds remaining from original project:	\$206,301
Sprinturf Change Order #6, #8, #9 Credits	\$345,888
Re-classification of Jefferson Park Expansion project funds:	\$ 51,764*
Re-classification of Del Norte Park funds	\$372,466
	\$976,419

\*This project is complete

Fiscal Impact:	Reviewed by:	ce Department
There will be no budgetary cash impact.		bo boparanona
If the above request is approved by the Cil funds reclassified (\$424,230) and the char \$976.419.00.		s request in the amount of
		Balance
Synthetic Turf Project Budget Line:	001-0321-050-44901-00186	\$206,301
Jefferson Park Expansion Budget Line:	001-0320-050-44901-00060	\$ 51,764
Del Norte Park Improvements Budget Line	001-0320-050-44901-00013	\$372,612
where synthetic turf replaces natural grass (chalking, dragging infields, mowing, irriga Legal Review:	ting, spraying of chemicals, irrigation re	
		City Attorney
Recommendation:		
Staff recommends reclassification of funds amount of \$951,432 (includes GRT) for the McNeil, Campbell and Nichol Shepard Fiel	e installation of additional synthetic turf i	
Approved For Submittal By:	CITY CLERK'S US COMMISSION ACTION	
Department Director City Manager	Ordinance No Referr Approved Denied	ued To: ed To: d o
s org managor		



900 Circle 75 Pkwy, Ste. 1750, Atla	inta, GA 30339 770-933-4070		
PROJECT: East Sanger Sport LOCATION: 2501 East Sange		C.O #: 6 DATE: 12/29/2014	
OWNER: City of Hobbs ADDRESS: 2501 East Sanger	., Hobbs, NM 88240		
ATTENTION: Doug McDaniel			
Description of changes to Contract by Scope of Work	this Change Order: s 1, 2, & 4 from scope of work.		
The Contract sum will be modified by Gross Receipt Sales Tax	this Change Order in the amount of	\$192,178.00 \$13,093.09	
Total Contract Deduct Change order		\$205,271.09	
Architect	Contractor	Owner	<del> </del>
Address	Address	Address	
Ву	Ву	By	
Date	Date	Date	
Notes:			

.



900 Circle 75 Pkwy, Ste. 1750, Atlanta, GA 30339 770-933-4070

PROJECT: East Sanger Sports Complex LOCATION: 2501 East Sanger St., Hobbs, NM 88240 C.O #: 7

DATE: 12/29/2014

OWNER: City of Hobbs ADDRESS: 2501 East Sanger., Hobbs, NM 88240

## ATTENTION: Doug McDaniel

Description of changes to Contract by this Change Order: Scope of Work

- Expand Nichol, McNeil, Paul white, & Campbell to fence line limits.
- Final change Value order may change based on unit price provided below once survey is performed after execution of change order.

Change order based on the following square footages per field

Nichol – 31,850 Square feet Mcneil – 43,100 Square feet Paul White – 35,000 Square feet Campbell – 42,900 Square feet

Total cost for the above four fields is Credit from original bid Total Change order \$1,144,900.00 (\$7.4904/S.F) \$378,527.00 \$766,373.00

The Contract sum will be modifie Gross Receipt Sales Tax	d by this Change Order in the amount of	\$766,373.00 \$52,212.99
Total Contract Change order		\$818,585.99
Architect	Contractor	Owner
Address	Address	Address
By	Ву	Ву
Date	Date	Date
Notes:		



900 Circle 75 Pkwy, Ste. 1750, Atlanta, GA 30339 770-933-4070

PROJECT: East Sanger Sports Complex LOCATION: 2501 East Sanger St., Hobbs, NM 88240

OWNER: City of Hobbs ADDRESS: 2501 East Sanger., Hobbs, NM 88240

### ATTENTION: Doug McDaniel

Description of changes to Contract by this Change Order: Scope of Work

• Deduct change order for deviation in actual square footage from bid schedule for alternate areas 3 and 5-18

C.O #: 8

DATE: 12/29/2014

Attachments: Change order breakdown

Gross Receipt Sales Tax	by this Change Order in the amount of	\$65,695.81 \$4,475.86	
Total Contract Deduct Change ord	er	\$70,171.67	
Architect	Contractor	Owner	
Address	Address	Address	
Ву	Ву	By	
Date	Dale	Date	

Notes:



900 Circle 75 Pkwy, Ste. 1750, Atlanta, GA 30339 770-933-4070

PROJECT: East Sanger Sports Complex LOCATION: 2501 East Sanger St., Hobbs, NM 88240 C.O #: 9 DATE: 12/29/2014

OWNER: City of Hobbs ADDRESS: 2501 East Sanger., Hobbs, NM 88240

ATTENTION: Doug McDaniel

Description of changes to Contract by this Change Order: Scope of Work

Credits for unused credits

- \$40,000.00 of drainage improvements contingency (\$10,000 Remaining)
- \$25,952.34 of sand contingency

Phase 1 sand contingency: 1.25 Pounds of sand installed per square feet @ \$0.15625/S.F. Total of 332,705 Square feet. Total Contract Value \$51,985.16

Phase 2 sand contingency: 1.25 Pounds of sand to be installed per square feet @ \$0.15625/S.F. Total of 314,000 Square feet. Total Contract Value \$49,062.50

Total sand contingency to be used 101,047.66

The Contract sum will be modified by this Change Order in the amount of Gross Receipt Sates Tax Total Contract Deduct Change order		\$65,952.34 \$4,493.33 \$70,445.67
Architect	Contractor	Owner
Address	Address	Address
Ву	Ву	Ву
Date	Date	Date
Notes:		